

SWEDE HOLLOW PARK MASTER PLAN

FINAL PREFERRED MASTER PLAN SEPTEMBER 10, 2019





SWEDE HOLLOW PARK | A NATURAL CORRIDOR

Vision Statement:

Swede Hollow Park is a unique green space with a rich history located in the Dayton's Bluff and Railroad Island neighborhoods. The master plan honors the natural, historical, and cultural elements to bring awareness of its significance in the City of Saint Paul. The plan is to maintain a natural corridor for a high quality ecosystem for the wellbeing of the people, flora, fauna, and water.





SWEDE HOLLOW PARK

A NATURAL CORRIDOR

Goals & Priorities

1. PARK INTERPRETATION & SIGNAGE

- + Natural, historical, & cultural stories
 - Migratory Bird Flyway, Dakota culture, Immigrants
- + Identify preferred sign locations
- + Connection to other destinations
 - Bruce Vento Nature Sanctuary, Downtown Saint Paul, East Side Heritage, Hamm Park
- + Opportunity for creative public art

2. ACCESS TO WATER

- + Daylighting Phalen Creek
- + Water quality with additional investigation on water source
- + Creative design by the water and education opportunity
- + Alternate trail type i.e. Boardwalk

3. NATURAL RESOURCE MANAGEMENT

- + Removal of invasive species i.e. Buckthorns, green ashes, Siberian elm, low quality vegetation
- + Enhance wildlife habitat i.e. Rusty Patched Bumble Bee, planting native plant species

4. VISIBILITY/SAFETY

- + Lighting
- + Emergency Call-Boxes
- + Removal of low quality vegetation
- + Activating the park brings more awareness i.e. partnering with Planning & Economic Development (PED) to activate north part of the park
- + Provide equitable park access

5. SPACE

- + Provide space to gather & events
- + Spiritual/Cultural healing space
- + Activating spaces with passive recreation & programming

6. OTHER

- + Trail improvements
- + Public Art
- + Play Space



MASTER PLAN GOALS & PRIORITIES







SWEDE HOLLOW PARK MASTER PLAN

Swedehenge **Drewry Tunnel** + Historical Bridge + Consult and work with Historic Preservation Commission (HPC) & Bridges Division for future improvements + Jurisdiction: Public Works, Bridges Division Proposed ADA Ramp -Access Central Gathering Space Improve Staircase Multi-use Overlook Lighting + Low dim amber light along Bruce Vento Regional Trail + Option to automatically turn off when park closes + Park light on bluff (active space) + Emergency Call Box Acquire Future Property + Recommendation to acquire property, if and when, private owners decides to sell Signage + Interpretative Signs + Wayfinding Sign + Seating places LEGEND Bluff -- - Property Line + Recommendation to remove large debris

North Access via Bruce Vento Regional Trail

Future Land Acquisition
+ 3 acre land in Housing Redevelopment Authority (HRA) property transfer to City for parkland

Access from Greenbrier St.

+ Shared path in HRA property - require easement

Bluff Area

- + Picnic Area
- + Play Area
- + Wood Land Garden
- + Improve path network

Historical Remnants

- + Historical Significance
- + Community recommends remnants to be protected & obtain historical status
- + Consult with HPC for process which can be community driven

Natural Resources Management

- + Remove invasive species and low quality vegetation throughout park
- + Enhance wildlife habitat i.e. Rusty Patched Bumble Bee, Migratory Birds

- Sewer Easement
 - Park Access
 - **Proposed East Access Route** Proposed North Access Route
- Future Bikeway **Existing Trail**
- Proposed Boardwalk
- Proposed Pedestrian Trail
- Proposed Trail Improvement ■ Proposed Site Furnishings
 - **Existing Park Light** Proposed Emergency Call Box
 - Proposed Park Light Existing Park Signage
 - Proposed Interpretive Sign Proposed Park Sign
 - Proposed Wayfinding Sign Existing Public Art
 - Propsoed Public Art

South Access via 7th/Payne Ave. + 7th Ave Bridge is a National Historic Civil Engineering

Landmark

+ Middle pond and lower pond are registered as National

+ Celebrate water - natural, historical, and cultural

+ Water feasibility study required for either water

- + Future improvements involve HPC & Bridges division
- + Jurisdiction: Public Works, Bridges Division

Public Art

- + Creative artwork to celebrate the stories of the park
- + Bring awareness to the park i.e. gateways
- + Enhance park user experience

+ Improve and stabilize slopes

+ Educational opportunities

Enhance Water & Wetland

+ Enhance aquatic habitat for wildlife

recirculation or water filtration

Sewer Easement

Wetlands

significance

MASTER PLAN PARK-WIDE RECOMMENDATIONS















SWEDE HOLLOW PARK MASTER PLAN
Final Preferred Master Plan
Project Manager: Cheeneng Yang, Cheeneng. Yang@ci.stpaul.mn.us | (651) 266-6414 Brett Hussong, Brett.Hussong@ci.stpaul.mn.us | (651) 266-6420

LIGHT | SIGN | ART PRECEDENT IMAGES









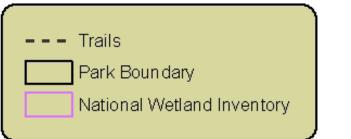
Natural Resources Management

- + Removal of invasive and low quality vegetation.
- + Enhance wildlife habitat i.e. Rusty Patched Bumble Bee, Migratory Birds
- + Removal will most likely happen in phases. Future opportunities to coordinate and involve volunteers removal i.e. Tree Trust.
- + Target plant communities compiled by Friends of the Mississippi River in 2011.
- + Use document as a guide. More extensive work is required for site preparation when the time comes.
- + Swede Hollow Park documents are available on the project website.





NOTE: Numbers on map refer to acreages per plant community unit






SWEDE HOLLOW PARK MASTER PLAN Final Preferred Master Plan Project Manager: Cheeneng Yang, Cheeneng. Yang@ci.stpaul.mn.us | (651) 266-6414

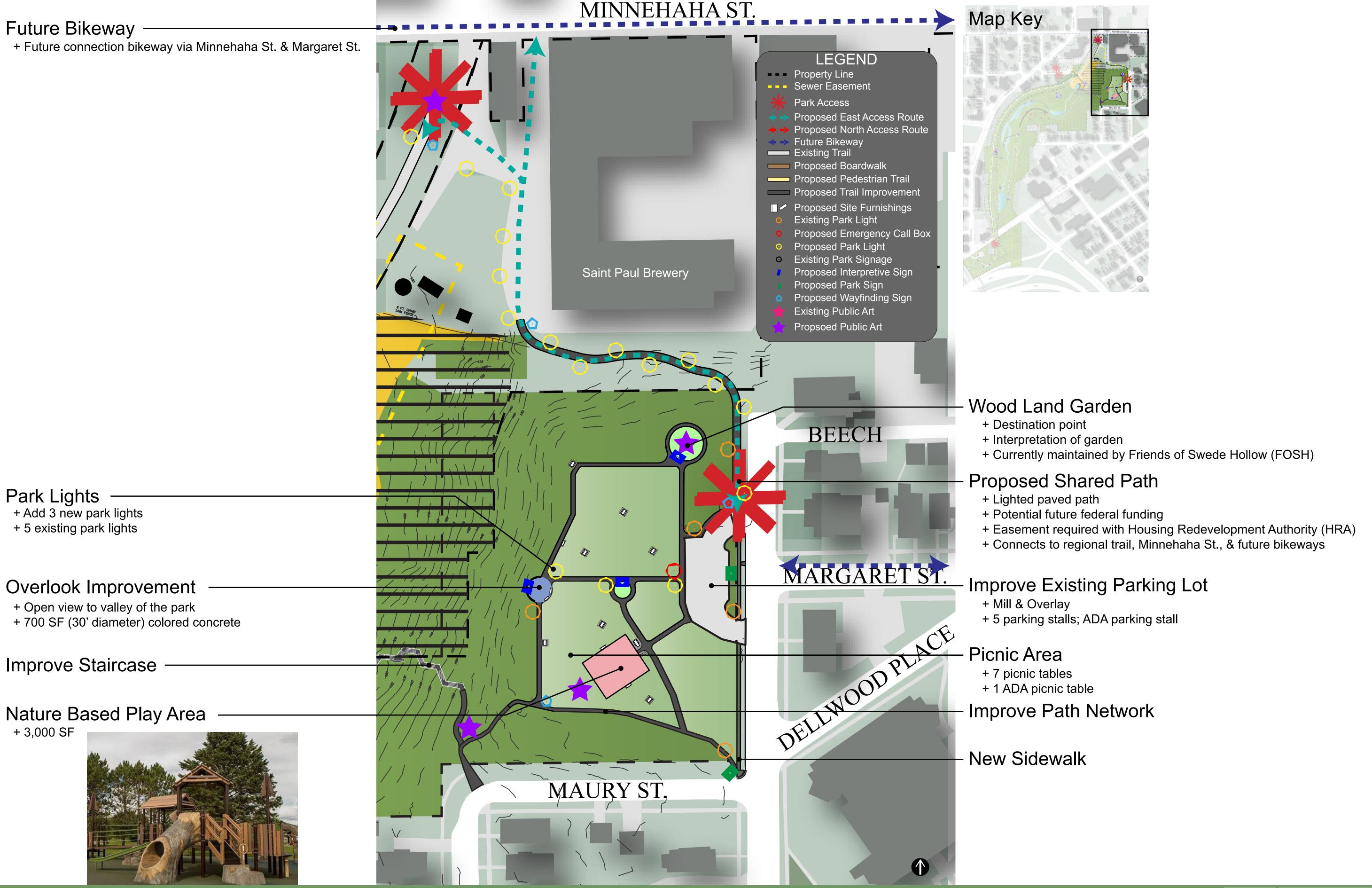
Brett Hussong, Brett.Hussong@ci.stpaul.mn.us | (651) 266-6420

TARGET PLANT COMMUNITIES PARK-WIDE RECOMMENDATIONS









BLUFF AREA MASTER PLAN ENLARGEMENT







ADA Ramp Access

- + Paved access
- + Coordinate with HCA Building Company
- + Jurisdiction: HCA Building Company



Multi-use Overlook

- + Open view to creek
- + 1,960 SF (50' diameter)
- + Space can be used for healing, education, & celebration - design to reflect history of the park
- + Access to aggregate trails (crushed gravel)

Northern Primitive Trails

- + 3'-4' Trails (crushed gravel)
- + Creates access to creek
- + 0.19 miles of new hiking trail

Create Riffles

- + Provide a variety of water movement
- + Enhance aquatic habitat by a variety of water movement



Creek Crossings

- + Access to water
- + Interaction with water

Creek Outlet

- + Continuous water flow
- + Reduce dredging
- + Enhance water quality & habitat in middle pond

Trail Improvement

- + Approx. 4,000 SF of trail improvement
- + Capitol Region Watershed District (CRWD) recommendation to raise trail in addition with draintile to prevent water from sitting on trail surface

Bee Lawn

- + Transform approx. 39,800 SF of turf
- + Add aggregate trail for exploration & education opportunities
- + Remove large boulders
- + Open view to creek inlet
- + Enhance habitat for pollinators



Trail Improvements

+ Bituminous Trail approx. 7,200 SF

Centralized Plaza

- + Seatwalls for seating
- + 1,664 SF (46' DIA.)
- + Design idea to relate to Dakota culture



Creek Inlet

- + Open and improve view to creek
- + Close Public Works stormsewer
- + Feasibility study required for water filtration or water recirculation

Creek Confinement

+ Increase water movement & visibility

Map Key

LEGEND

- - Property Line
- - Sewer Easement
- Park Access
- **Proposed East Access Route** Proposed North Access Route
- Future Bikeway Existing Trail
- Proposed Boardwalk
- Proposed Pedestrian Trail Proposed Trail Improvement
- Proposed Site Furnishings **Existing Park Light**
- Proposed Emergency Call Box Proposed Park Light
- Existing Park Signage
- Proposed Interpretive Sign Proposed Park Sign
- Proposed Wayfinding Sign
- Existing Public Art
- Propsoed Public Art

MIDDLE SWEDE HOLLOW

Middle Pond

BEAUM(N'


MASTER PLAN ENLARGEMENT

SWEDE HOLLOW PARK MASTER PLAN

Final Preferred Master Plan Project Manager:

Cheeneng Yang, Cheeneng. Yang@ci.stpaul.mn.us | (651) 266-6414 Brett Hussong, Brett.Hussong@ci.stpaul.mn.us (651) 266-6420








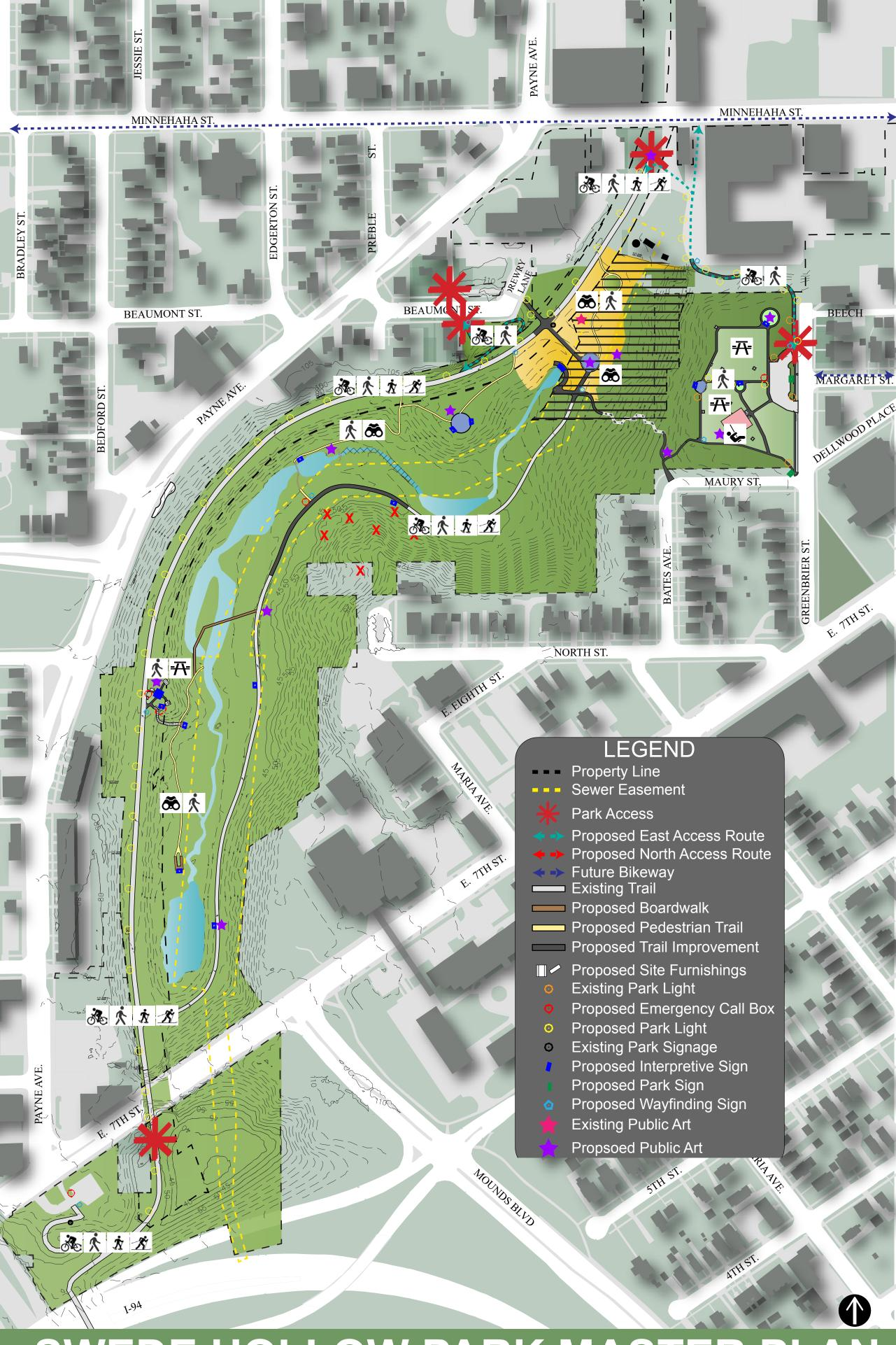


MASTER PLAN ENLARGEMENT











Walking/Hiking





Cross Country Skiing



Snowshoeing




Wildlife Observation



Play Area

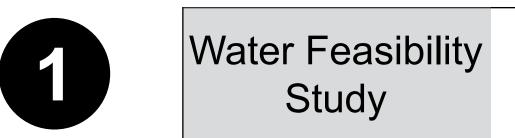








TOP 5 FUTURE PROJECTS



\$88,000.00

2

Historical Remnants

\$15,200.00

3

Oak Savanna or Bee Lawn

\$55,000.00

4

Phalen Creek
Restoration
(Upper, Middle, Lower Pond)

\$1,000,000.00

5

Lower Aggregate

Trails

(Southern Aggregate Trails)

\$30,000.00

Assumptions: Cost are based upon 2019 pricing. Costs do not include inflation. Community advisory committee assisted in 'ranking' the list of priority projects. Factors such as funding, sequencing, and logical combination with other city projects may shift the rankings.




OTHER FUTURE PROJECTS

6	Lighting - Regional Trail	\$600,000.00		Play Area	\$300,000.00
7	Greenbrier Access	\$970,000.00	15 G	Informal sathering Space	\$70,000.00
8	Staircase	\$750,000.00 - \$1,000,000.00	16	Centralized Plaza	\$160,000.00
9	Mid-Aggregate Trails (Northern Aggregate Trails)	\$64,000.00		Park Signage (Wayfinding & Interpretation Signage)	\$121,000.00
10	Wood Land Garden	\$44,000.00	18	Future Land Acquisition	TBD
11	Boardwalk	\$250,000.00	19	Parking Lot	\$100,000.00
12	Bluff Overlook	\$580,000.00	20	Overall Natural Resources	\$500,000.00
13	Multi-use Overlook	\$81,000.00	2	Management ADA Ramp	\$450,000.00 - \$550,000.00

^{*}Assumptions: Cost are based upon 2019 pricing. Costs do not include inflation. Community advisory committee assisted in 'ranking' the list of priority projects. Factors such as funding, sequencing, and logical combination with other city projects may shift the rankings.*







POTENTIAL FUNDING SOURCES

Federal Funding:

- + Federal Transportation Grants
- + North American Wetlands Conservation Act Grants Program

Local Funding:

- + Community Development Block Grant (CDBG)
- + Capital Improvement Budget (CIB)
- + Capitol Region Watershed District (CRWD)
- + Environment and Natural Resources Trust Fund (ENRTF)
- + Saint Paul Parks Conservancy

State Funding:

- + Minnesota Pollution Control Agency Clean Water Partnership Grant
- + MN Metro Greenways Ecological Restoration
- + MN Department of Natural Resources Grants
- + Legacy Funds

Volunteer/Partnerships:

- + Friends of Swede Hollow (FOSH)
- + Tree Trust
- + Great River Greening
- + Urban Roots

PROJECT FUNDING SOURCES

+ Lower Phalen Creeek Project (LPCP)



NEXT STEPS

September 2019:

- + September 12th: Parks Commission for Master Plan Approval
- + September 23rd: Citywide Transportation Meeting
- + Final Preferred Master Plan send electronically & upload to project website

Please visit the project website for future updates:

www.stpaul.gov/SwedeHollowMasterPlan



GRACIAS - UA TSAUG - TOKSA AKE - THANK YOU

Thank you for your participation and your ongoing support in the Swede Hollow Park Master Planning process!



