





CITY OF SAINT PAUL

PARKS AND

RECREATION



TRANSFORMATION OF THE SAINT PAUL PARK AND RECREATION SYSTEM

PROJECT BACKGROUND

F



1,000 WAYS TO RECREATE

17 MILES OF THE MISSISSIPPI RIVER

- 17 PARKS
- **6** MAJOR TRAILS


5 HISTORIC & PRESERVE SITES

- 4 LAKES
- 2 DOG PARKS
- **1** ARCHERY RANGE

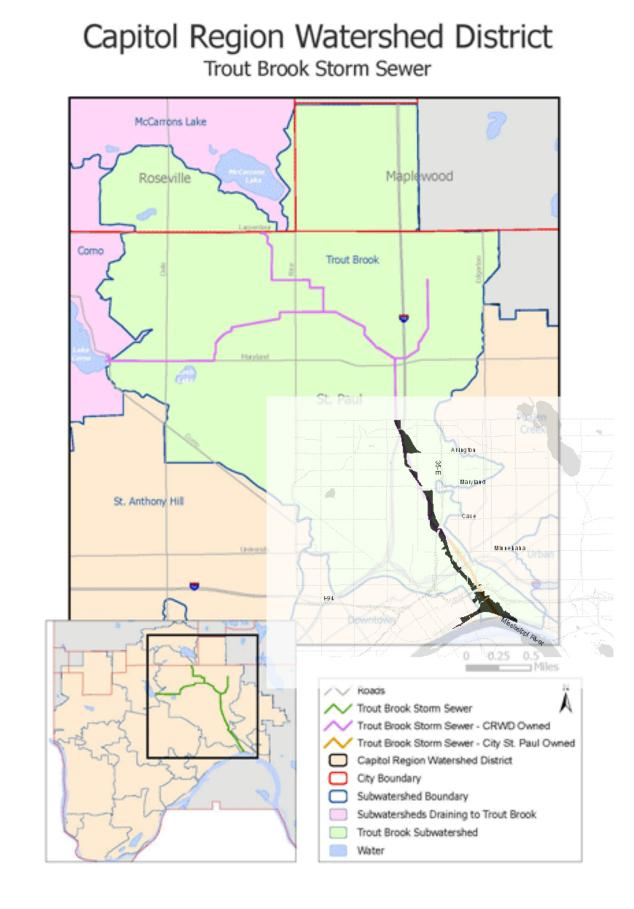
^{East Bank} Mississippi River **Regional Trail Corridor**

Master Plan

Saint Paul, Minnesota







(in blue)

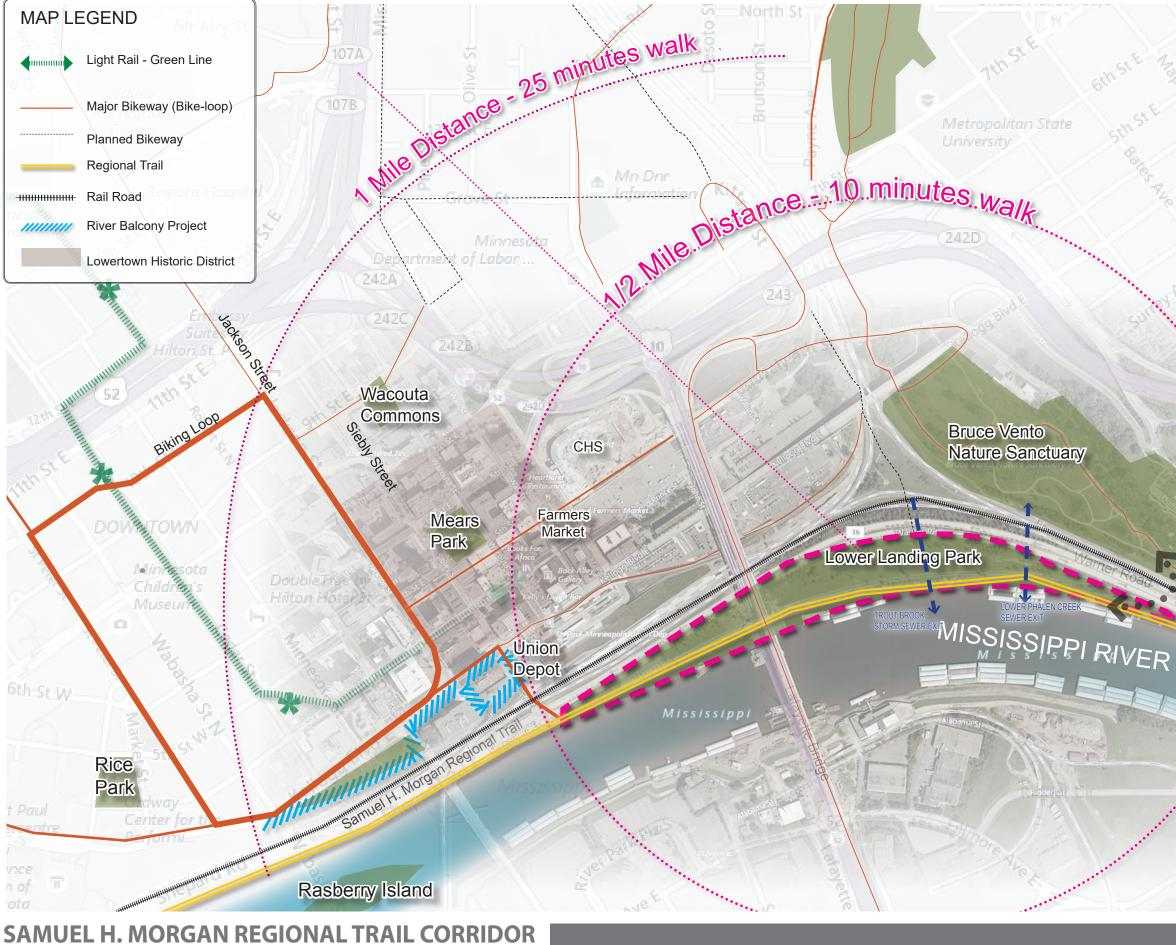




SAMUEL H. MORGAN REGIONAL TRAIL CORRIDOR **LOWER LANDING PARK RENOVATION PLAN**

CONTEXT





LOWER LANDING PARK RENOVATION PLAN



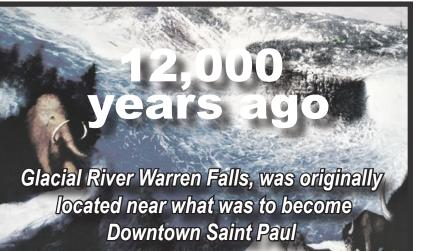
Proposed Bridge to connect existing trail

Indian Mounds Regional Park

Adams Foc













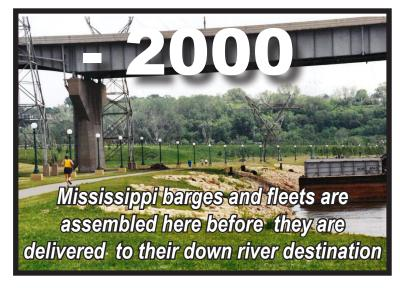




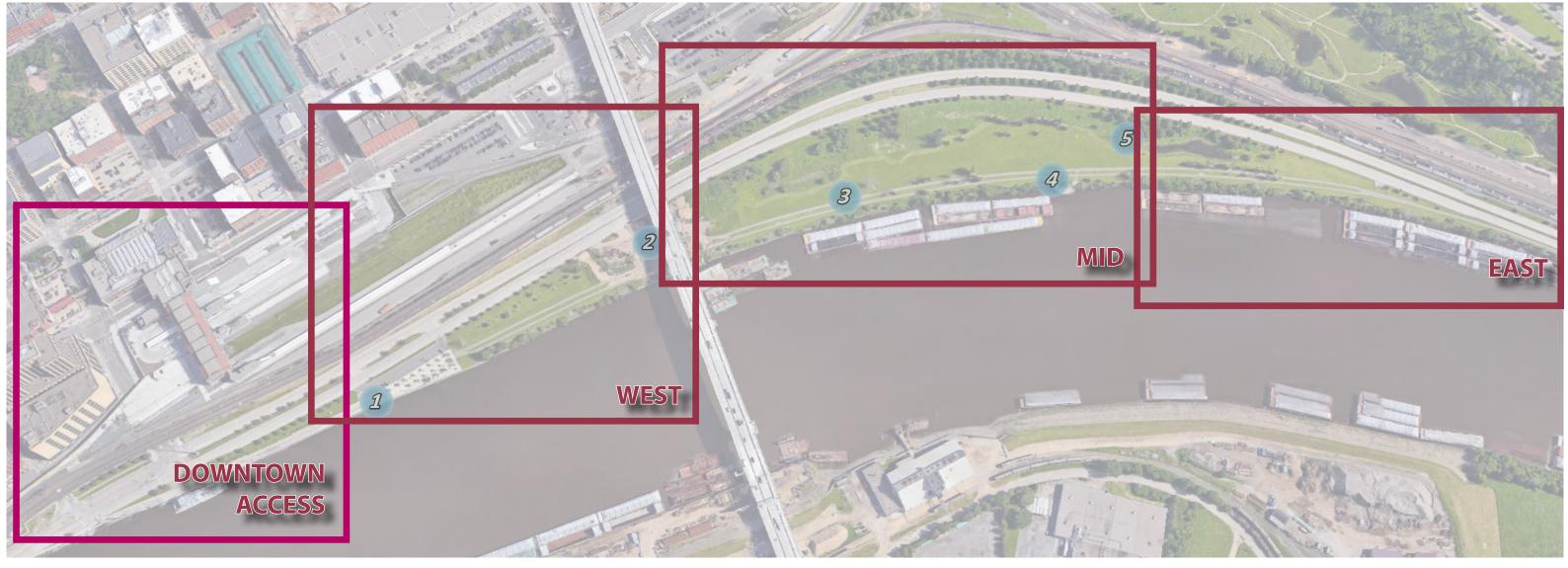


HISTORICAL CONTEXT



























CURRENT CONDITIONS



2017



PLANNING PROCESS

SAMUEL H. MORGAN REGIONAL TRAIL CORRIDOR LOWER LANDING PARK **RENOVATION PLAN**

2018

February

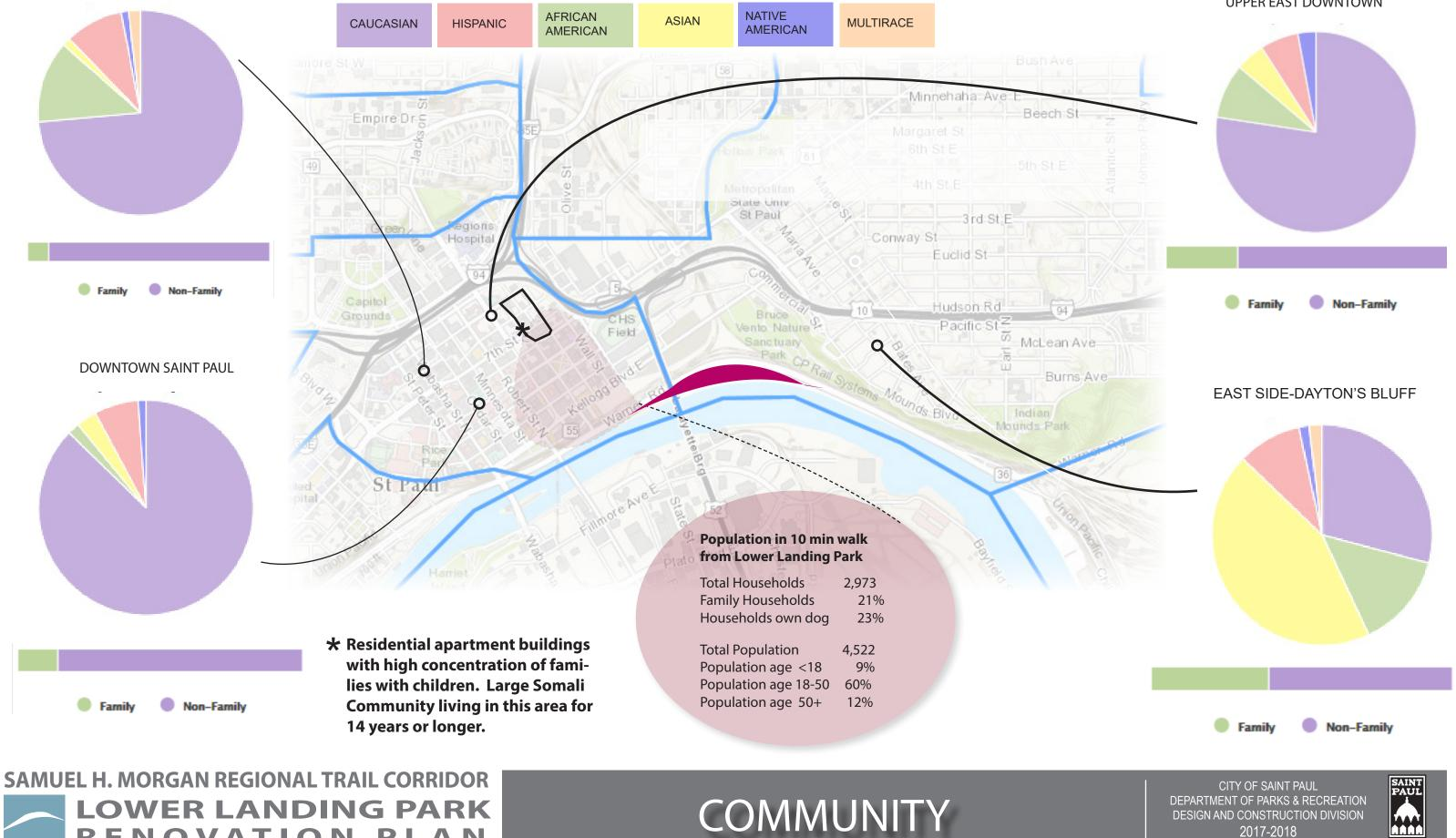
March





UPPER WEST DOWNTOWN

Population by race



RENOVATION PLAN

COMMUNITY

UPPER EAST DOWNTOWN

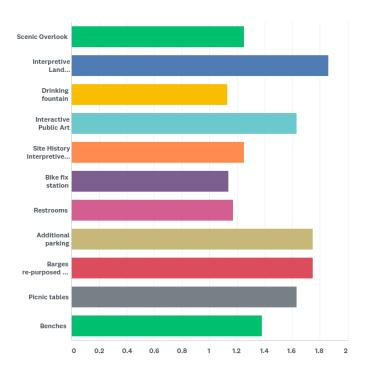
CONCERNS

ACCESS PARKS FEELS ISOLATED NOT ENOUGH INFORMATION ABOUT PARK OR TRAIL SAFE PLAY SPACES FOR KIDS



MORE RECREATIONAL ACTIVITIES DOG PARK LOOPING TRAIL KEEP OPEN LARGE AREAS

Q4 What features would you like to see added to the park?







INPUT SUMMARY

VISIONS

HISTORIC PARK ACTIVE PARK PUBLIC ART PARK

ile/walk Paths!! (2)	
ike t windles Boots \$\$(2)	
iles For SALDE	
w of Born From Sneer Model NO FORL SUFE.	
dd a stage at lover landing Park for bands to play	- Better WEB CAR AND ADA ACCES
rees autrace Cans	- Active uses that will generate income to the partet
	- skate park.
of park any far find tends of allow SHOP/ aft	
111. TABLOS IN Moke Contokrable, Accessible mus we can Cover.	
per agriculture opportunities - community service	
sor sponding / keep tox down.	
AROON PLOTS - Maight time + Ninter uses Keel	Some Arear Dois Free (No D2-Plinks)
ENNIS COURT	For vios.
and or the past unless buceous is Down when	
anderson T From lowerrown To Park + Back.	
INT FINDING FROM Lower 10 11	
From to get there.	



TRAIL USERS ORIENTED ACTIVITIES AND NEEDS

ENCOURAGE THE USE OF TRAIL AS PRIMARY ACCESS INSTEAD OF DRIVING PREVENT THE ADDITION OF TRAFFIC IN THE AREA PROGRAM IS ORIENTED FOR DOWNTOWN RESIDENTS



Users: Neighborhood children Teens from schools nearby Seniors Parents with strollers People of all abilities Employees during lunch break Dog walkers Processions

Needs:

Alternative walk loops Drinking fountain Picnic Areas Shade and rest area Food trucks Play elements Site Map and Information Dog bags



Users: Residents/Runners Employees exercising Racing Events Runners coming from Upper Landing

Needs: Training loops Different terrains Drinking fountain Informational Signs Distances information Exercise Equipment



Potential Users: Residents Commuters Children Employees exercising Bikers coming from Upper Landing and Battler Creek

Needs:

Connection to other route Directional signs Informational map Resting areas/views Activities for children Exercise Equipment Training tracks Drinking fountain ACTIVITIES MEETING THESE GOALS BREAK SOCIAL BARRIERS AND MAKE PEOPLE FEEL COMFORTABLE SHARING PUBLIC SCAPES AMONG CULTURALLY DIVERSE GROUPS

ACTIVITIES AND PLACES THAT:

	PROMOTE EXCHANGE	ENCO COLLAB
	INTERACTIVE LEARNING FOOD TRUCKS ICE CREAM TRUCKS	COLLABORA SOCCER BASKI MULTI US
pper ireek	PARTNERSHIPS BIKE RENTAL	VOLUNTEEF PUBL
routes	FARMERS MARKET EXTENSION	COLLAB FURN
	PUBLIC ART PERFORMANCES	PARTNERS COMMUNITY O SPORT

SAMUEL H. MORGAN REGIONAL TRAIL CORRIDOR LOWER LANDING PARK RENOVATION PLAN

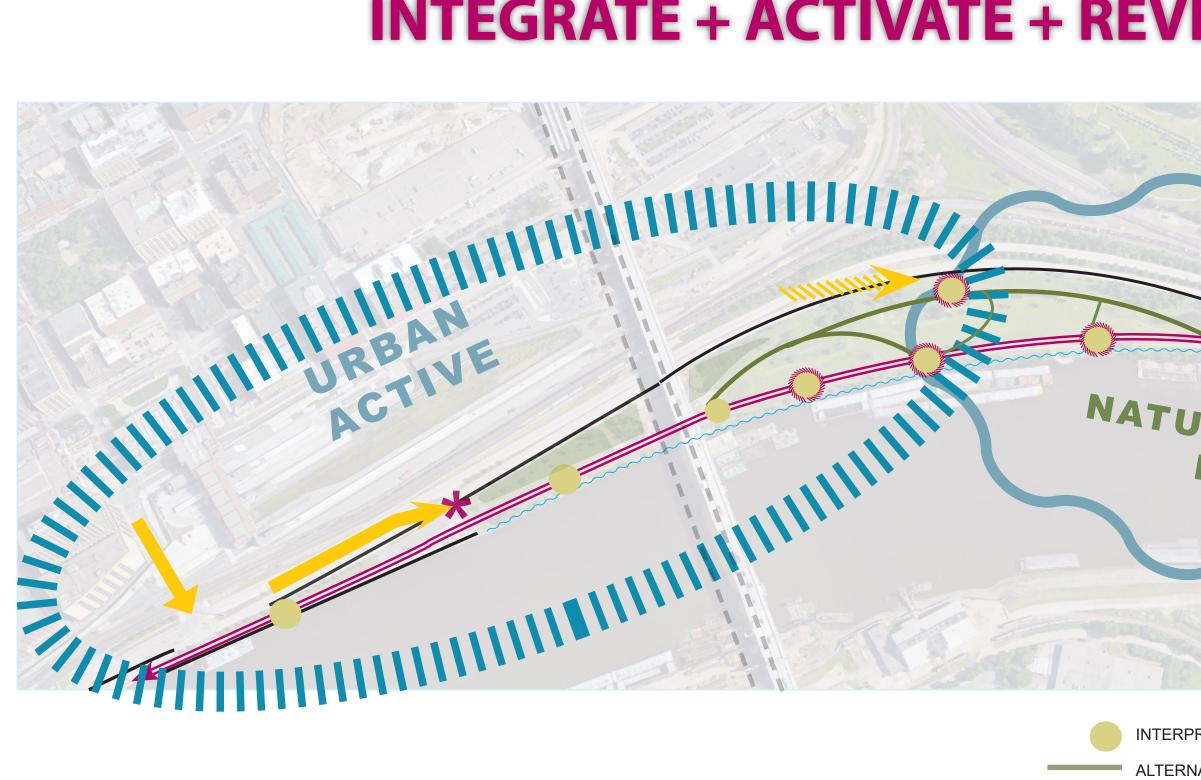
PROGRAM APPROACH

CULTURAL DIVERSITY APPROACH

ALLOW DURAGE **CELEBRATION** BORATION **ATIVE GAMES: GATHERING SPACES FOR R-FUTSAL FESTIVALS AND EVENTS (ETBALL JSE COURTS** LAND HISTORY **DAKOTA SPIRITUALITY ER PROGRAMS PUBLIC ART** LIC ART **CELEBRATION** BORATIVE **OF THE RIVER -WATER** NISHING **CELEBRATION OF SHIP WITH : HISTORY** ORGANIZATIONS **T CLUBS**



INTEGRATE + ACTIVATE + REVEAL





SAMUEL H. MORGAN REGIONAL TRAIL CORRIDOR **.OWER LANDING PARK RENOVATION PLAN**

DESIGN FRAMEWORK



NATURE ORIENTED PASSIVE

INTERPRETIVE STATIONS

ALTERNATIVE TRAIL AND LOOPS





RECREATIONAL PROGRAM

- $(\mathbf{1})$ PUBLIC ART GALLERY
- 2 **IMPROVED PICNIC AREA/ ACCESS TO FISHING DECK**
- 3 DOG PARK
- (4) **FUTSAL COURTS**
- (5) HALF BASKETBALL COURTS
- (6) PUMP TRACK
- (7) CHILDREN AND TEENS PLAY AREA
- 8 **EXERCISE COURSE**
- 9 **GATHERING SPACE FOR EVENTS / FRISBEE ACTIVITES**
- (10) LAND & RIVER INTERPRETIVE OVERLOOK
- (11) MULTIUSE OPEN FIELD / NATIVE LACROSSE FIELD - COMMUNITY PARTNERSHIP
- (12) COTTONWOOD TREE FOREST - DAKOTA SPIRITUALITY ACKNOWLEDGE - PUBLIC ART
- **BIRD WATCHING TRAIL** (13)

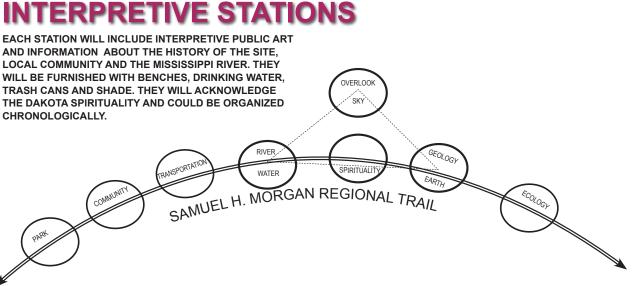
SERVICES

- A EXISTING PARKING
- B PARKING EXPANSION FOOD TRUCKS
- © DROP-OFF ACCESS
- **D** PORTABLE POTTY SHELTER
- INFORMATION KIOSK /BIKE FIX STATION

WINTER ACTIVITIES

CROSS COUNTRY SKI TRAIL SLEDDING HILL

CHRONOLOGICALLY.



SAMUEL H. MORGAN REGIONAL TRAIL CORRIDOR LOWER LANDING PARK **RENOVATION PLAN**

RENOVATION PLAN





















INTERPRETIVE STATION 2



INTERPRETIVE STATION 1 PARK AND TRAIL INFO

RECREATIONAL PROGRAM

- PUBLIC ART GALLERY 1
 2
- IMPROVED PICNIC AREA/ ACCESS TO FISHING DECK
- ③ DOG PARK④ FUTSAL CO FUTSAL COURTS
- HALF BASKETBALL COURTS
- 5 6 PUMP TRACK
- 7 8 CHILDREN AND TEENS PLAY AREA EXERCISE COURSE
- **③** GATHERING SPACE FOR EVENTS / FRISBEE ACTIVITES

SAMUEL H. MORGAN REGIONAL TRAIL CORRIDOR **LOWER LANDING PARK RENOVATION PLAN**

ACTIVE PROGRAM



SERVICES

A EXISTING PARKING PARKING EXPANSION - FOOD TRUCKS DROP-OFF ACCESS PORTABLE POTTY SHELTER INFORMATION KIOSK /BIKE FIX STATION

WINTER ACTIVITIES

CROSS COUNTRY SKI TRAIL SLEDDING HILL





RECREATIONAL PROGRAM

- GATHERING SPACE FOR EVENTS / FRISBEE ACTIVITES
 LAND & RIVER INTERPRETIVE OVERLOOK
 MULTIUSE OPEN FIELD / NATIVE LACROSSE FIELD COM
- MULTIUSE OPEN FIELD / NATIVE LACROSSE FIELD COMI
- 2 COTTONWOOD TREE FOREST DAKOTA SPIRITUALITY ACKNOWLED
- 13 **BIRD WATCHING TRAIL**

SERVICES

A EXISTING PARKING PARKING EXPANSION - FOOD TRUCKS O DROP-OFF ACCESS D PORTABLE POTTY SHELTER **INFORMATION KIOSK /BIKE FIX STATION**

WINTER ACTIVITIES

CROSS COUNTRY SKI TRAIL SLEDDING HILL



SAMUEL H. MORGAN REGIONAL TRAIL CORRIDOR **LOWER LANDING PARK RENOVATION PLAN**

PASSIVE PROGRAM

PEDESTRIAN BRIDGE TRAIL LINK PROPOSAL TO RECONNECT THE RIVER WITH **DAKOTA SACRED PLACES**

41111



PROJECT INFORMATION www.stpaul.gov/LowerLandingRenovation

PLAH

Bianca Paz bianca.paz@ci.stpaul.mn.us 651.266.6418 Brett Hussong brett.hussong@ci.stpaul.mn.us 651.266.6420

CITY COMPREHENSIVE PLAN - PARKS & REC CHAPTER (2010)

- Promote Active Lifestyles
- Ensure convenient and equitable access to parks and recreation facilities
- Complete the trail and bikeway system
- Provide functional, accessible and secure bike racks at all parks and recreation centers
- Provide programming and education on biking and walking
- Provide better public information on getting to parks and recreation facilities on foot and bike
- Safe and secure access to and use of parks and trails
- Improve public safety in parks
- Apply Crime Prevention through Environmental Design (CPTED) principles and design review for Parks and Recreation projects.
- Improve communications on public safety issues
- Explore increasing the use of proven technologies in Parks and Recreation facilities to improve public safety and prevent crime.

GREATER LOWERTOWN MASTER PLAN (2012)

- Growth in the neighborhood will require better connections to existing parks and open spaces.
- Recreational connections are incomplete; they can be completed east of the Lafayette Bridge.
- Connect Lowertown to Bruce Vento Nature Sanctuary that offers unique access to nearby wilderness
- The Lowertown population will grow in numbers and diversity; the neighborhood's open spaces should adapt to these changes.
- There is a lack of recreational opportunities. Strategies Proposed: Locate additional recreation space east of the Lafayette Bridge. Activate the Riverfront with a promenade, Lower Landing Park and pro gramming per the Great River Passage Plan

Incrementally improve sidewalks to become part of the neighborhood's valued open space system.

Create roof top gardens as part of the open space system.

Connect the Bruce Vento Nature Sanctuary, Swede Hollow Park, and other East Side recreational destinations.

SAMUEL H. MORGAN REGIONAL TRAIL CORRIDOR LOWER LANDING PARK **RENOVATION PLAN**

Create an inviting trail connection from downtown to Bruce Vento Regional Park and Swede Hollow Park

McCarrons County Park in Roseville

- Add off leash dog park areas and children's play areas and public art for increased livability and to attract future residents to the downtown area.
- Add amenities such as outdoor exercise stations, shaded seating areas, and other elements that appeal to a burgeoning senior population

TROUT BROOK REGIONAL TRAIL (2009) COMMUNITY VISION FOR LOWER PHALEN CREEK


(St. Paul Department of PED and the office of the Dayton's Bluff District 4 **Community Council**)

- Reclaim former rail-yards in the Trout Brook Corridor and the Lower Phalen Creek area and restore habitat and ecological health of the corridor and floodplain.
- Restore a portion of Trout Brook and wetland in the greenway corridor and the Lower Phalen Creek site. Create trail and natural community connections from McCarrons Lake to the Mississippi River.
- Provide a natural amenity to adjacent neighborhoods and Lowertown.
- Connect to the Mississippi River with trail under Kellogg Bridge and along an existing gravel road toward Warner Road.
- Cross Warner Road and railroad tracks with a pedestrian bridge.
- Create a link between University Avenue and Warner Road that will provide the critical trail link to the Mississippi River and Sam Morgan **Regional Trail.**

PROJECT BACKGROUND








SYSTEM PLAN RECOMMENDATIONS (2010)

• Trails: Trout Brook Regional Trail from Lower Landing Park to Lake

Downtown Parks: The largest Park in downtown at 21 acres is the Lower Landing Park created by the relocation of Warner Road just east of Jackson Street. The park currently has a multi-use paved trail, river overlook, and numerous picnic tables and benches.

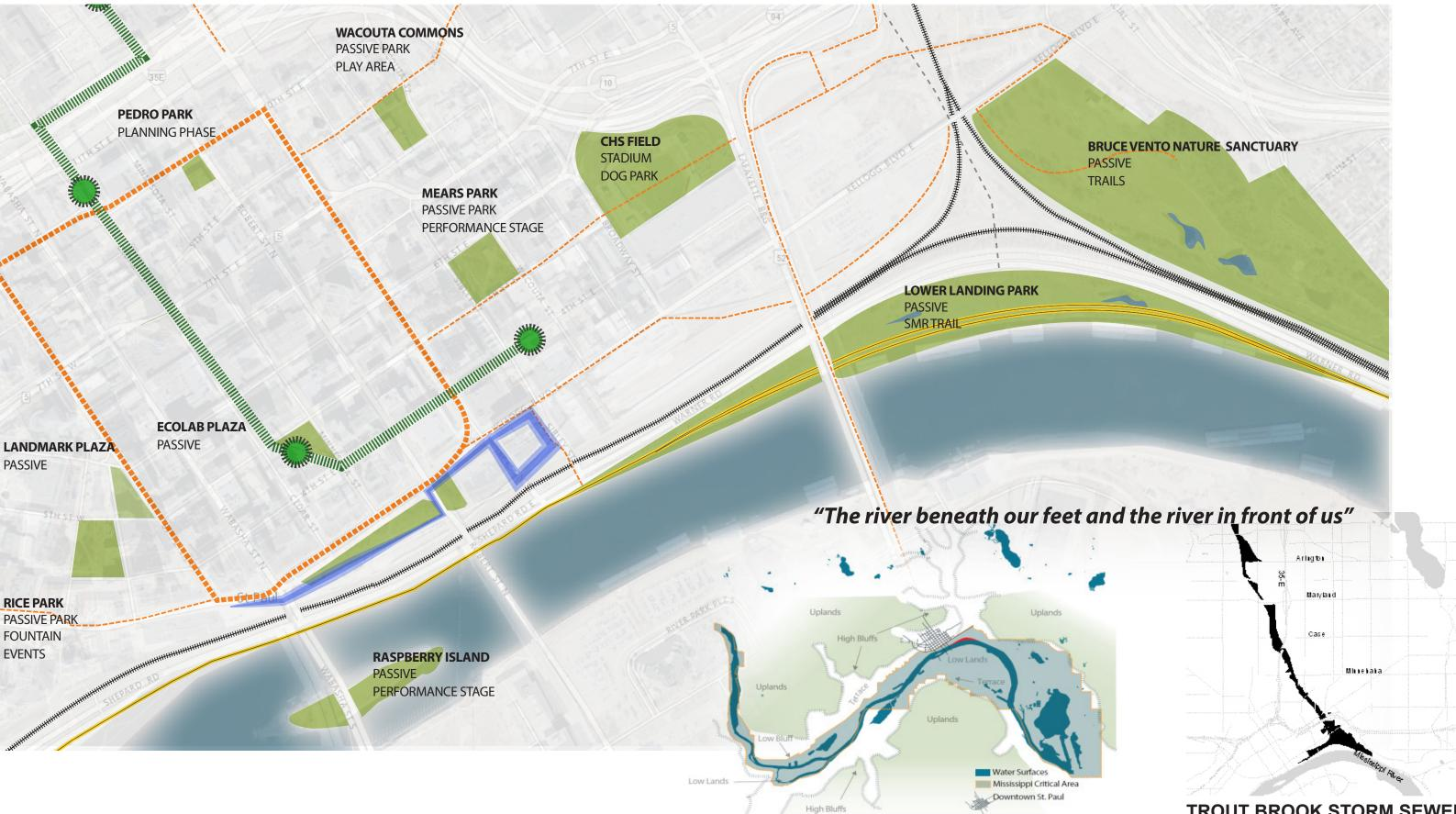






GREEN & BLUE NETWORK

MISSISSIPPI RIVER FLOODPLAIN



TROUT BROOK STORM SEWER A century-old storm sewer system

