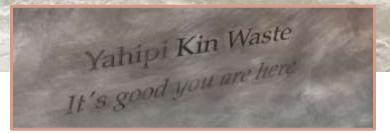
HIDDEN FALLS / CROSBY FARM

Regional Park Advisory Committee Meeting #1

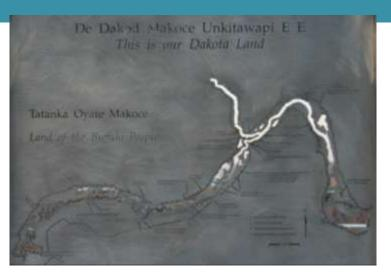
October 16, 2018

St. Paul Parks & Recreation, Design & Construction Division



Agenda

- Welcome & Introductions
- Committee role and expectations
- Project overview
 - Timeline, context and location, goals
 - Natural Resources Inventory
 - Cultural Resources (history, site significance)
- Engagement to-date
- Online Survey (closes end of October)
- Great River Passage Review
- Priorities identified to date
- Break-out groups
 - Review GRP, share your input, report back to committee
- Wrap up, next steps







Committee Role



Project Overview

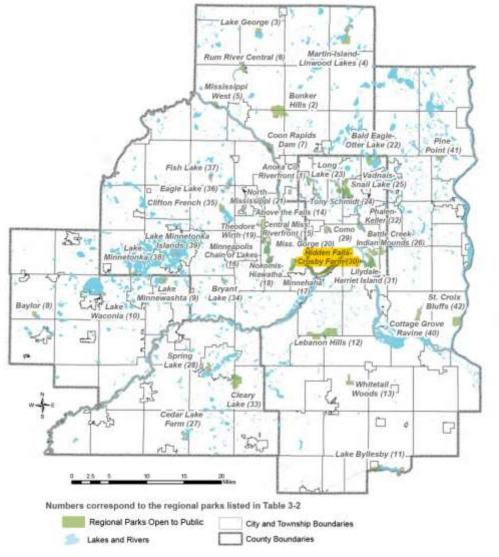
- Timeline
 - Public input August to November 2018
 - Second committee meeting November 2018
 - Open House to verify feedback January 2018
 - First draft report late January 2019
 - Revisions February to April 2019
 - Final report approved June 2019
- Approvals by Metropolitan Council, Parks Commissioners
- Pipeline of funding available

Project Overview: Regional Parks

From the Metropolitan Council,

- Regional parks are typically 200-500 acres in size and accommodate a variety of outdoor recreation activities. There are 42 regional parks in the metro area. Hidden Falls is 130 ac, while Crosby is 480 ac.
- The regional parks system draws more than 58 million visits every year –
 more than the Mall of America. It adds untold value to the livability and
 attractiveness of our communities. 530,000 people visit this park annually
 (year-round, data from 2017)
- and Park funds come from a variety of sources, including the State of Minnesota's Clean Water, Land & Legacy Amendment, and the Environment and Natural Resources Trust Fund.
- Service area is the whole metropolitan area, far beyond the City of St. Paul

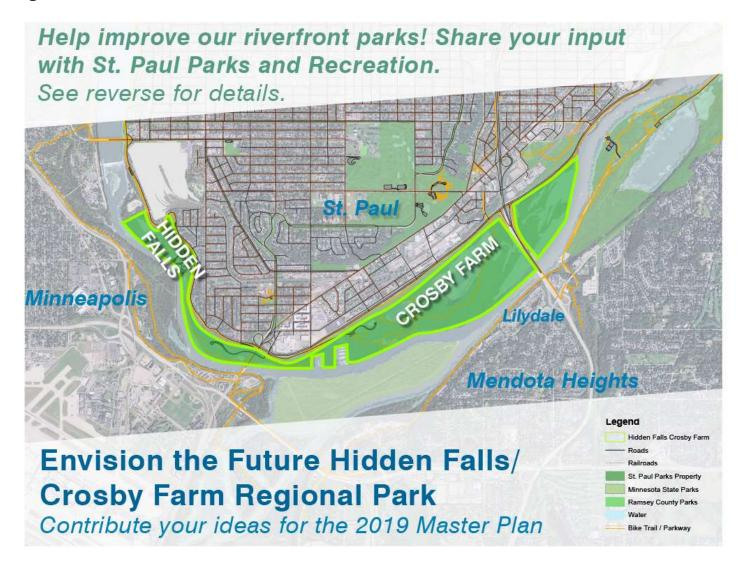
Project Overview: Regional Parks



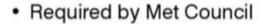
Regional Parks as of 2014

Regional Parks		Regional Park Implementing Agency
1	Anoka County Riverfront Regional Park.	Anoka County
2	Sunker Hills Regional Park	Anoka County
9	Lake George Regional Park	Anoka County
4	Martin-Island-Linwood Lakes Regional Park	Anoka County
5	Mississippi West Regional Park	Anaka County
e)	Rum River Central Regional Park	Anoka County
7	Coon Rapids Dam Regional Park	Anaka County/Three Rivers
8	Baylor Regional Park	Carver County
9	Lake Minnewashta Regional Park	Carver County
10	Lake Waconia Regional Park	Carver County
11	Lake Byllesby Regional Park	Dakota County
12	Lebanon Hills Regional Park	Dakota County
13	Whitefall Woods Regional Park	Dakota Courty
14	Above the Falls Regional Park	Minneapolis Park & Recreation Board
15	Central Mississippi Riverfront Regional Park	Minneapolis Park & Recreation Board
16	Minneapolis Chain-of-Lakes Regional Park	Minneapolis Park & Recreation Board
17	Minnehaha Regional Park	Minneapolis Park & Recreation Board
10	Nokomis-Hawatha Regional Park	Minneapolis Park & Recreation Board
19	Theodore Wirth Regional Park	Minnespolis Park & Recreation Board
20	Mississippi Gorge Regional Park	Minneapolis/Saint Paul
21	North Mississippi Regional Park	Minneapolis/Three Rivers
22	Bald Eagle-Otter Lake Regional Park	Ramsey County
20	Long Lake Regional Park	Rampey County
24	Tony Schmidt Regional Park	Ramsey County
25	Vadnais-Snall Lake Regional Park	Ramsey County
26	Battle Creek & Indian Mounds Regional Park	Ramsey County/St. Paul
27	Cedar Lake Farm Regional Park	Scott County
28:	Spring Lake Regional Park	Scott County
29	Como Regional Park	Saint Paul
30	Hidden Falls-Crosby Farm Regional Park	Sant Paul
31	Litydale-Harnet Island & Cherokee Heights Regional Park	Saint Paul
32	Phalen-Keller Regional Park	Saint Paul/Ramsey County
33	Cleary Lake Regional Park	Three Rivers (Scott County)
34	Bryant Lake Regional Park	Th ree Rivers Park District
35	Olifton E. French Regional Park	Three Rivers Park District
30	Eagle Lake Regional Park	Three Rivers Park District
97	Fish Lake Regional Park	Three Rivers Park District
38	Lake Minnetonica Regional Park	Three Rivers Park District
39	Lake Minnetonika Islands Regional Park	Three Rivers Park District
40	Cottage Grove Ravine Regional Park	Washington County
41	Pine Point Regional Park	Washington County
42	St. Croix Bluffle Regional Park	Washington County

Project Overview: Location



Project Overview: Master Plan Goals



- Allows City to request funding
- · Respond to nearby development pressures
- Identify and reach out to new park visitors



SSSS, Pulsons and Bromgers

PROMOTE MASTER PLANNING AND HILP PROVING INTEGRATED RESOURCE PLANNING ACROSS JURISDICTIONS.

Placeing - Strategy 1: Regional park implementing agencies are required to propose a master plan for each Regional Parks System facility it owns ans/or colombia.

Mohre, Stat. 47th 15th suppliese a require grow to the clarestroped by auch registrate grant registrate-ording appearing to convenidation with all afficients or invalingations. Whilst this stabilities requires unity grow measure gates pare registrate grant to explore earling appearing. Whe Claresti requires registrate patient for earling registrate grant specific patient, participated patient sources of foodballs attended patient for earling registrate grant towards. In other data special procession foodballs, Marchet plants programs for the registrate grant towards and on the patient controlled foodballs grant to explore a programs of the first proposal grant templement they appeared as or orthood in districting the supplies of exceptionings, indevolutement and proposal for frequency facilities.

The piece hotaled the regional pack implementing approxyle extinates of use and costs. The install pack process allows resoluted to packingste in the development of the piece and other units of government to traver what is prevent for a pack and one if affects their. Collectivity these results place to form the regional pack registerating approxy approxy packing pack for angular packing pack. For a regional pack inspiration packing approxy approximate pack for acquired of development through the frequent Pack Capital Improvement Programs, the proposed proposition for a consistent with a Counterful approximate treater place.

Master plans will be reviewed by the Countil for consistency with the and other Countil policy plans. Inconsistent plans will be returned with comments to the regional park emplananting agency, which must be revised, resolved for and approved by the Countil to be eligible for Countil funding.


Moles. Bits. 475. 350 point-doe for the system manifels on marker parts. Exempter, to dissert a provide guidance on firendiness of recitation. A place is realised when the neighbor paint separametry appropriate a marker place invendment to the Council to change the original proposed for acquarition are less development, or whom it has developed expeditors and/or development, or whom it has developed expeditors and/or development, or whom it has developed expeditors additional detail. The Council or approve are point the market part assembled for causes and others the place to the explane past registerated against the resistance that accounts and others.

Master Plan Contant Requirements and Funding Process.

Each reader plan for regional parks, park reserves, and special remarks: features must substantiate information for each of these factor.

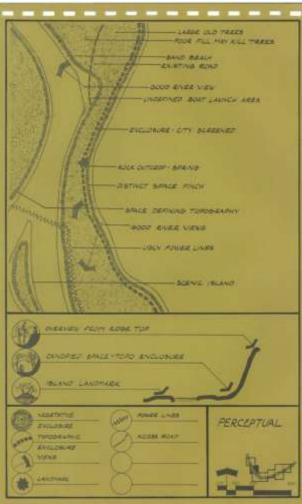
 Boundaries and assignations conto. A bit of penaltr to be acquired and the collected total cost and attached for their acquisition, and intermediation on admini resources, who suitability, special assessments, pertential contentration based on clad from the Asks government organizations to provide a report every 10 to 20 years, listing plans for:


- Park boundaries and acquisitions
- 2. Stewardship
- 3. Demand forecast
- Park development/ improvement concept
- Potential conflicts
- 6. Public services (utilities)
- 7. Operations
- Public engagement and participation
- 9. Public awareness
- 10. Accessibility
- 11. Natural resources



Project Overview: Previous Master Plan







Project Overview: Hidden Falls



Project Overview: Hidden Falls

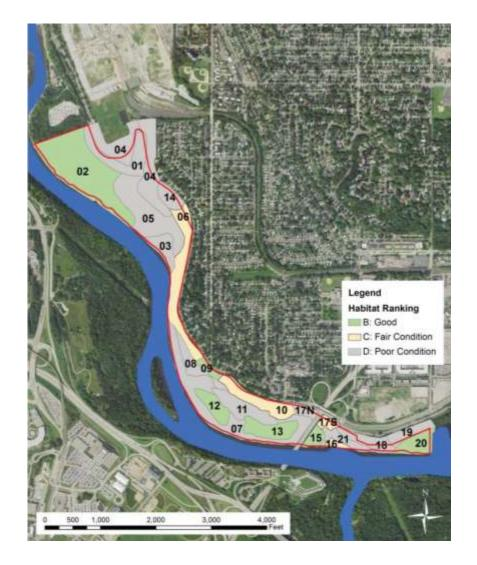


Project Overview: Natural Resources

Draft Natural Resources Inventory complete for Hidden Falls (by Great River Greening)

Preliminary findings show that much of the park receives a C or D, no area received an "A" in habitat quality





Project Overview: Crosby Farm



Project Overview: Crosby Farm



Project Overview: Cultural Resources



Natural Resources & Volunteer Work

- Several local groups volunteer in the park including MISS NPS, FMR, GRG
- City works with Conservation Corps of Minnesota completed
 24 acres forest enhancement work in 2017 (Crosby)
- Conservation Corps assisted with 27 acres of herbaceous species management in 2018, and 18.5 acres of hardwood trees were planted in 2016 and 2017 (Hidden Falls)
- 100 trees planted at National Public Lands Day in 2017 (Hidden Falls); 800 trees planted throughout 2017
- Goats grazed 24 acres in 2017

Project Overview: Programs

- Many programs and events are held in the park
- St. Paul Parks & Recreation runs day camps and many partners such as the YMCA and NPS lead events





Project Overview: Recent Investment

- Hidden Falls minor repairs to the stone stairs (2007) and stream restoration (2011), both less than \$5,000
- Proposal for Hidden Falls North Asphalt Drive Replacement estimated in 2011 to cost \$730,000 (not completed)
- Crosby Elway Parking Lot, ADA curb cuts, and signage \$370,000
 State Legacy Amendment and Watershed District, 2015
- Crosby Pavilion Renovations \$150,000 (approximate cost) CIB Capital Maintenance, 2012
- Crosby West Entrance Parking Lot & Trails \$450,000 CIB/CDBG, 2011

Project Overview: Outreach to date

- Great River Passage (2012)
- National Public Lands Day 2017
- Pulling Together WCCO
- Survey (open until end of October)
- National Public Lands Day/Pop Up Meeting 2018
- West 7th/Fort Road Federation board meeting
- Cleveland and Montreal PHA Resident Council
- Additional Focus Groups in October/November





Survey Preliminary Results (703 responses)

Q3 What do you like best about Hidden Falls / Crosby Farm Regional Park?

Mississippi Boat Launch Place Riverfront Close to Home Hidden Falls

Location Big Paths Lake Feels Undeveloped Nature

Wilderness River Middle of the City Trails Green Space

Quiet Variety Wild Scenic Peaceful Escape Proximity Water Access
Scenery

What activities do you typically do at this regional park?

Answered: 637 Skipped: 31

walking or running

biking.

poliar blading

canseing/kayaki
ng

wtudy birds or other animala

fishing

picnic,
barbecue, gr...

programmed/plan
ned activiti...

Please rank these potential improvements from most likely to improve your use of the park (top/lowest number) to least likely (bottom/highest number):



Survey closes November 1, 2018

Great River Passage

- 2012 Master Plan Approved
- Completed/Ongoing:
 - New GRP Division
 - Crosby entry and parking lots
 - Paddleshare
 - Ongoing invasive species removal
 - Environmental Learning Center
 - Wayfinding



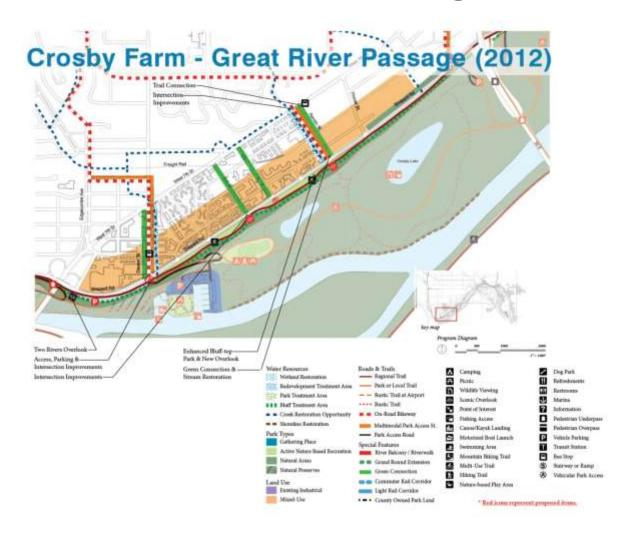
Additional projects specific to Hidden Falls / Crosby Farm

Great River Passage

Hidden Falls - Great River Passage (2012)



Great River Passage







BREAK OUT GROUPS

Create a "Big Idea" statement for the park (10 mins)
Review previous park plans (Great River Passage) (5 mins)
List your group's priority improvements (10 mins)
Choose someone to report back on what you discussed

BREAK OUT GROUPS

Report back on the "big idea" and group priorities

Priorities Identified To-Date

- Restore stairs and falls area at Hidden Falls
- Repair boardwalk and lake paths at Crosby Farm, stabilize flooding across paths
- Create a park feature that acknowledges the cultural significance and the meeting of the waters and Bdote
- Restore pavilions and update bathrooms at Hidden Falls
- Add nature-based play area to Hidden Falls
- Wayfinding signs, especially indicating short walking loop in both parks; add more resting points along trails
- Improve entry, enhance safety at Mississippi River Blvd
- Build a weather-proof shelter for larger groups (safety)

Wrap Up / Next Steps

- Focus groups are meeting October to early November 2018
- Next committee meeting November 2018 review survey results, Natural Resources Inventory for Crosby Farm, and refine priorities list
- Open House January 2019 to review the draft report
- Submit report to Met Council late January
- Complete report approved June 2019

Your Assignment

Please discuss this project with your representative groups and bring back their comments to our next meeting

THANK YOU!

 For up to date information, visit the project website: https://www.stpaul.gov/hidden-falls-crosby-farm-master

Project Overview: Partnerships

https://www.youtube.com/watch?v=k_jWJgXxRlg&feature=youtu.be

