Saint Parks and Recreation

Welcome & Introductions





Agenda:

- A) Project Overview
- B) Site Analysis & Preliminary Concepts
 - + History
 - + D10 Como Report Summary
 - + Opportunities & Constraints
 - + Parking Lot Concepts
- C) Next Steps
 - + Project Schedule



Como Lakeside Pavilion



Project Overview

Funding: Approx. \$1.6M from State Legacy Grant

- + Approx. \$168K for design
- + Approx. \$1.5M for construction

Objective: To resurface the Como Golf Course parking lot and the north & south Lakeside Pavilion Parking lots including updating stormwater management, and bicycle and pedestrian circulation.

Goals: Design for a sense of arrival and to utilize space for full potential.





Site Analysis Existing Parking Lots & Concepts



Como Golf Course Parking Lot




Lakeside Pavilion N Parking Lot




Lakeside Pavilion S Parking Lot



History













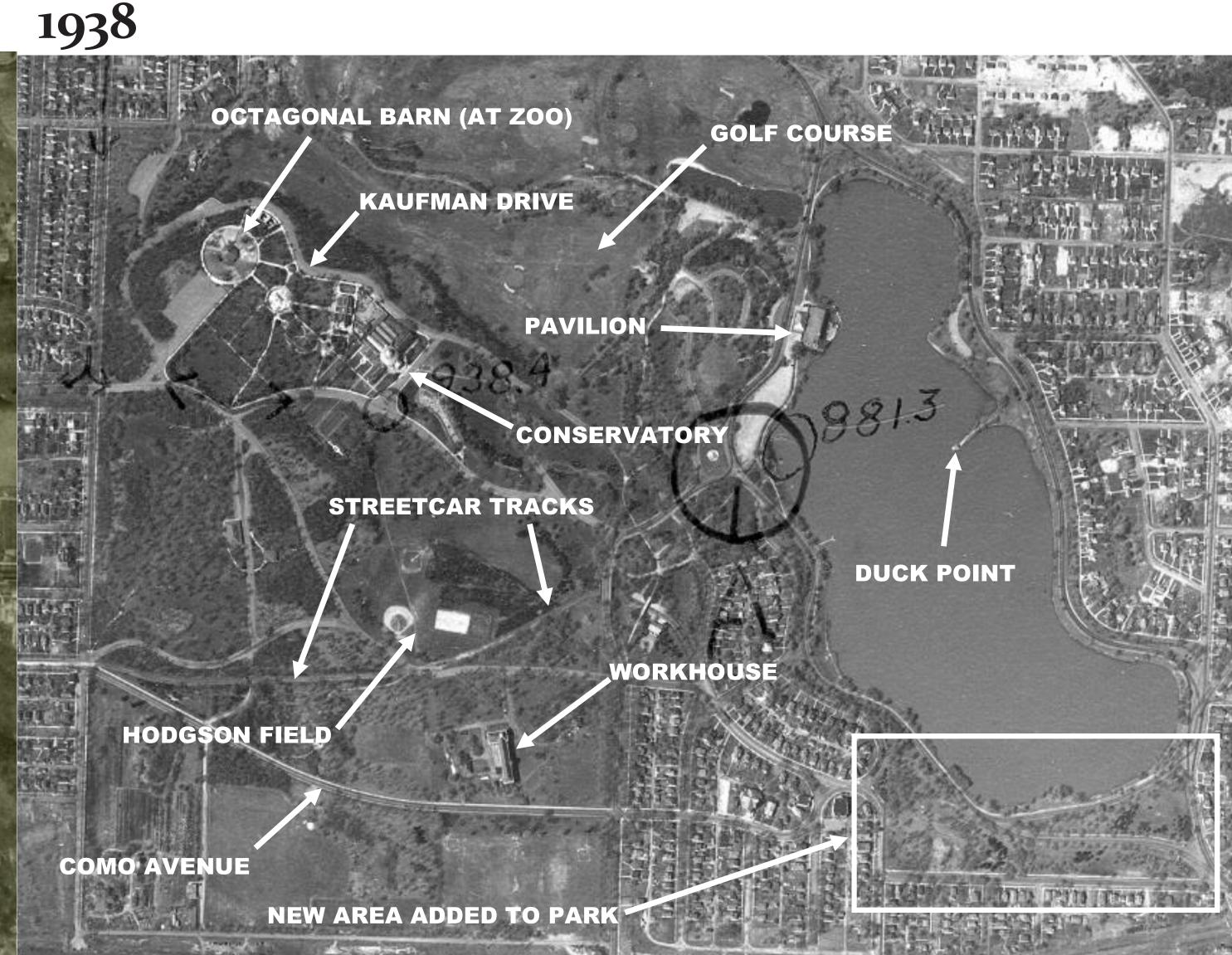


Minnesota Historical Society




History Cont.







CONSERVATORY



1992 - Lakeside Pavilion is rebuilt based on original 1905 architecture design.



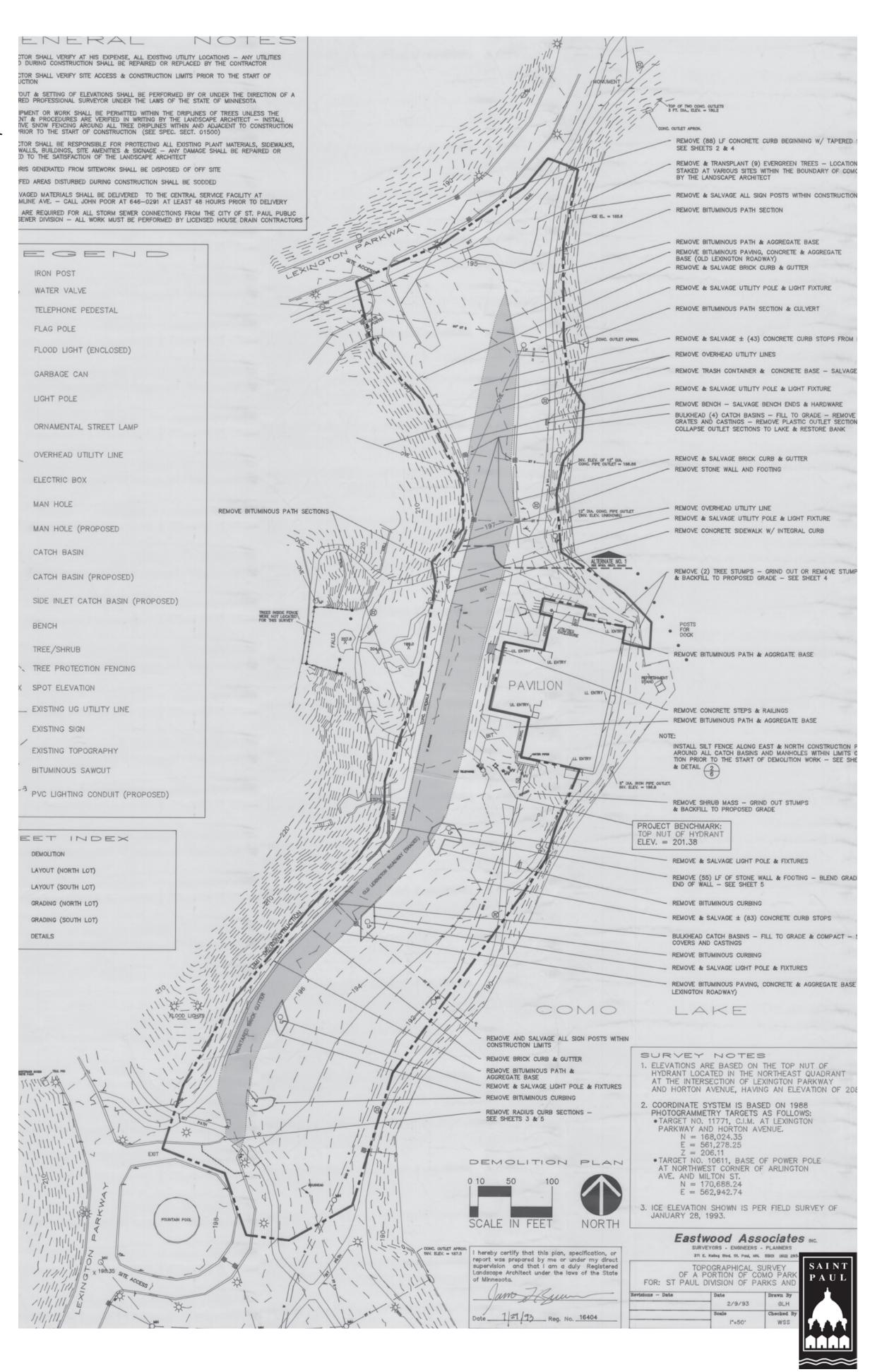
History Cont. 1929- Money for the golf course raised

1956 - New sewer & water installed to Lakeside Pavilion

1986 - Renovation to Lakeside Pavilion

1993 - Construction of parking lots in current layout





D10 Report Summary

SIGNAGE

Suggestions & Requests

- + Campus wide pedestrian wayfinding needed
- + Master Map w/key attractions/
- + Request to divide Como Park
- to five color coded sub-divisions.
 - + Kiosks at Key Locations
- + Lakeside Pavilion and Golf House Signage
- + Recommendation for icon and color coding
- + Replace trail pedestrian wayfinding & directional signage + Striping and arrows on paths

Wayfinding priority to pedestrian bridge over Lexington Pkwy.

*Red text - Potential items to be included in the Golf Course & Lakeside Pavilion Parking Lot project scope of work.

Como Park Sub-Divisions:

- Como Lake
- Zoo & Conservatory
- Picnic & Event Areas
- Golf Course/Skiing
- Pool/McMurray Field/Woodland Outdoor classroom/Audubon Woods

Kiosk Locations:

- Lakeside Pavilion
- Zoo & Conservatory
- Midway Parkway @ Hamline
- East side of lake (Wheelock Pkwy Entrance)
- McMurray Field/Pool
- Como/Horton/Lexington Confluence

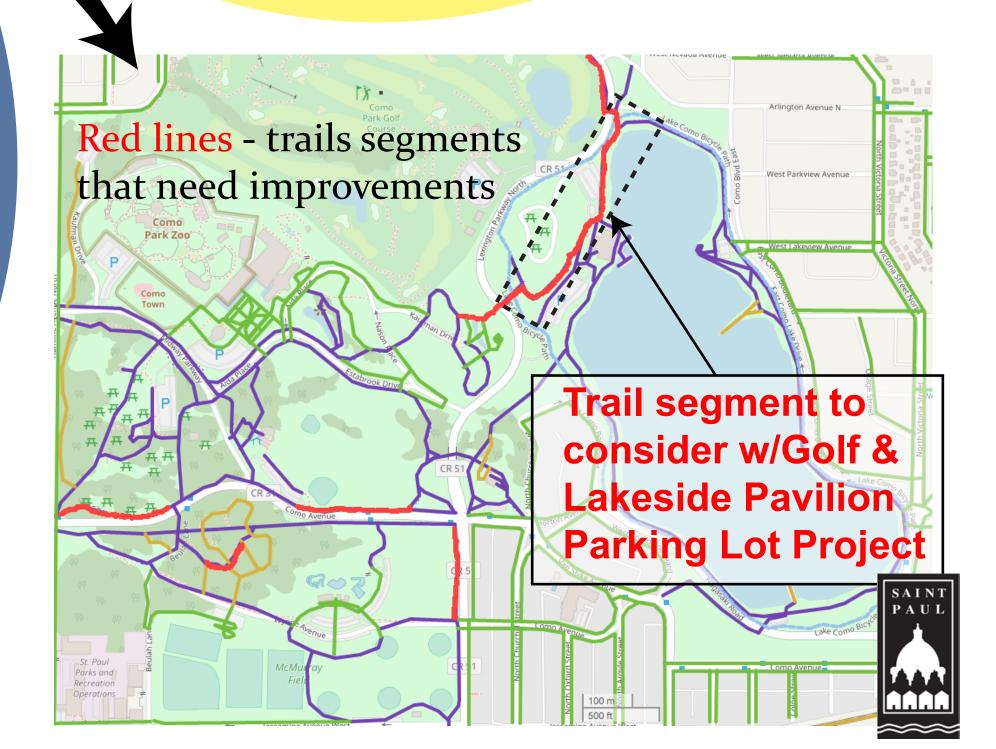
TRAILS Suggestions & Requests

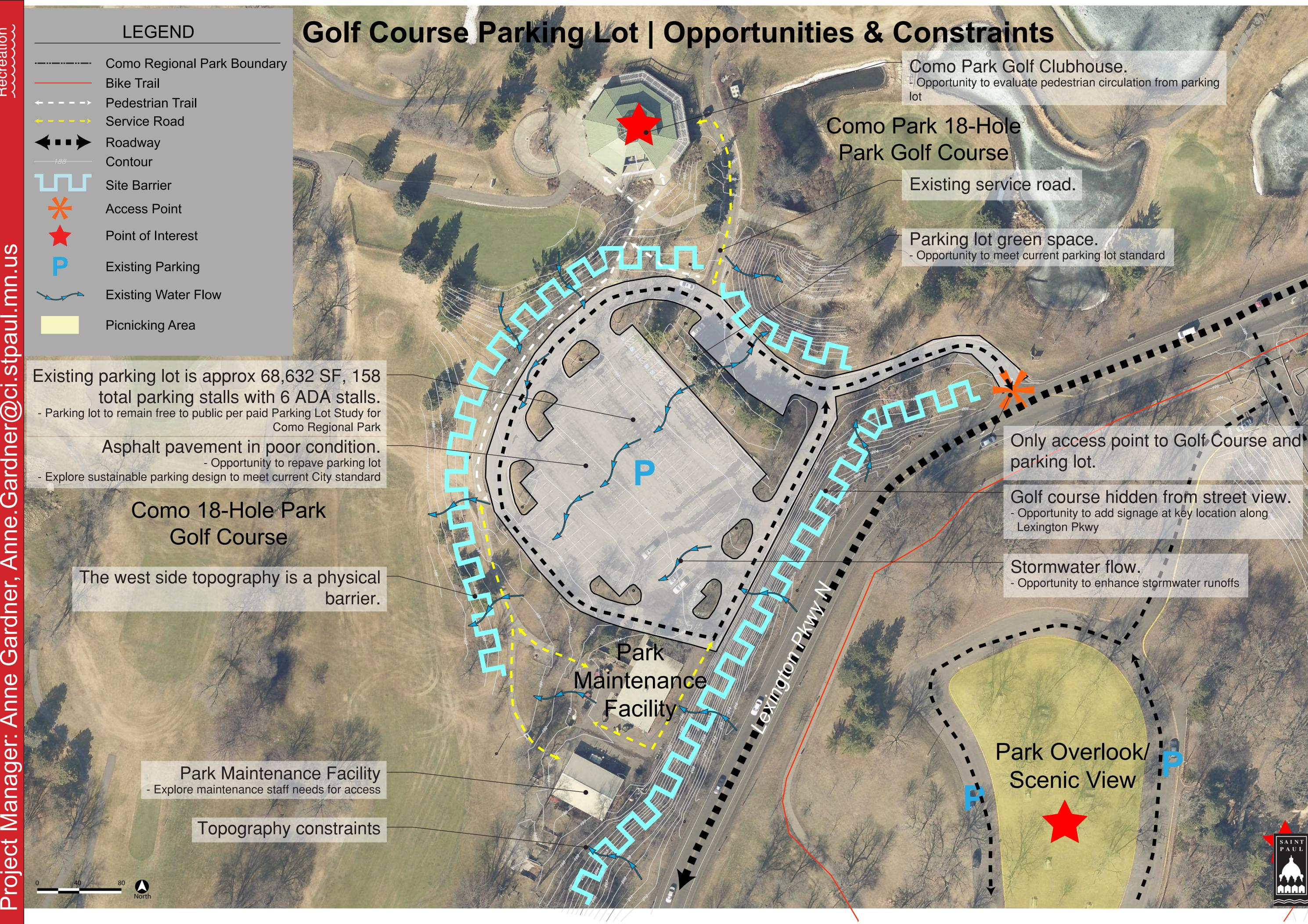
- + Prioritize trail segments for repave or rebuild
- Study impacts of Lake Como trail from one to two-way. Consider plowing in winter.
 - + Add trail signage & wayfinding
- + Preferred two-way north and south trail between Lakeside Pavilion & crosswalk at Lexington Ave & Como Lake Dr
- + Consider adding north-south trail across Estabrook Dr, west of Lexington
- + Enhance crosswalk safety connections to Grand Round - Maryland/Wheelock (east) & Como/Hamline (west)

AMENITIES

Parkwide Recommendations

- + Reduce speed limits w/tabled crosswalk at key locations (no specified location) + Add site furnishings along trails (bench, trash receptacles, compost at
- high-use buildings, water fountain-pet fountain, bicycle racks)
 - + Trail vegetation maintenance
 - + Screening of commercial trash containers
 - + Addition of portable restroom facilities in strategic locations, especially for off-season





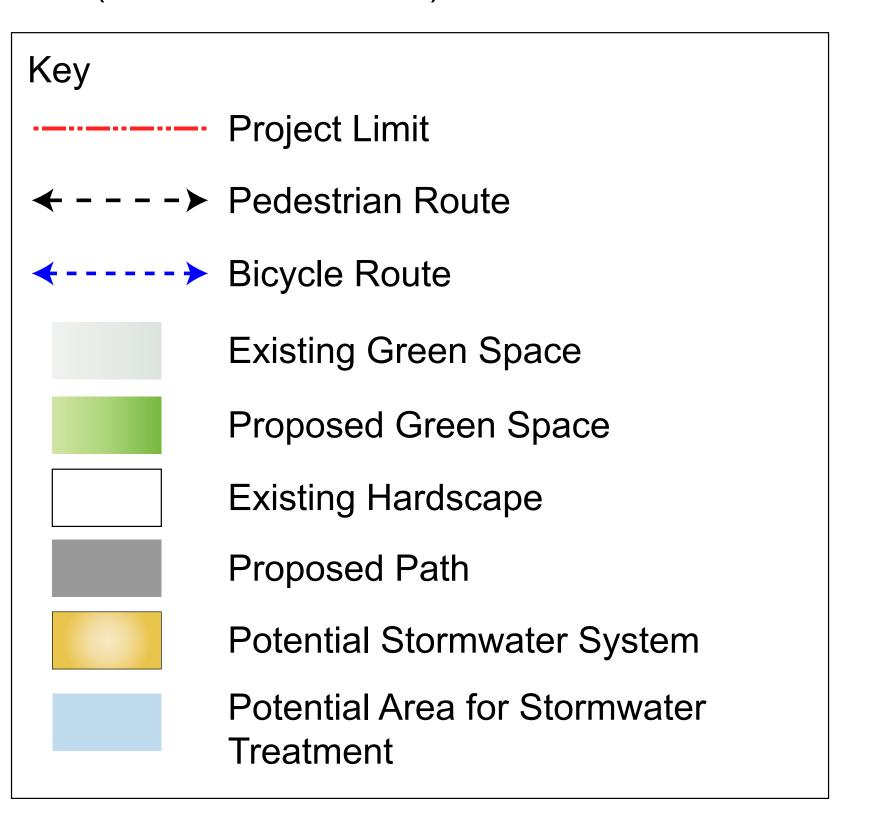
Saint Parks and Recreation

Golf Course Parking Lot | Preliminary Concept

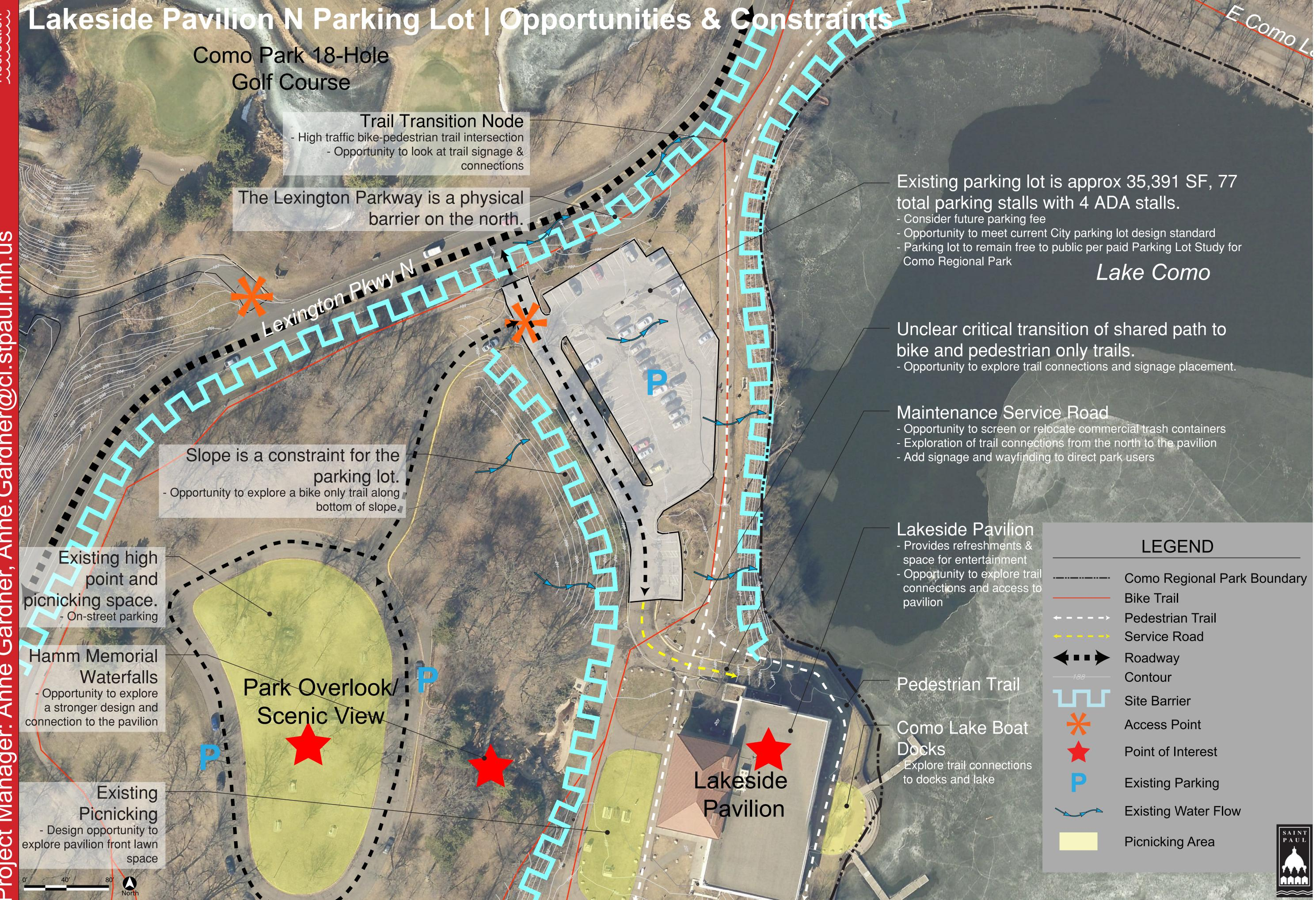


GOLF COURSE PARKING LOT PRELIMINARY CONCEPT:

- APPROX. 158 TOTAL PARKING SPACES (158 EXISTING PARKING)
- APPROX. 8 ADA SAPCES
- APPROX. 30 NEW SHADE TREES
- PERIMETER ONE DIRECTION TRAFFIC
- BETWEEN PARKING TWO DIRECTION TRAFFIC
- 90° ANGLED PARKING
- APPROX. 4,019 SF INTERIOR LANDSCAPE (872 SF REQUIRED)





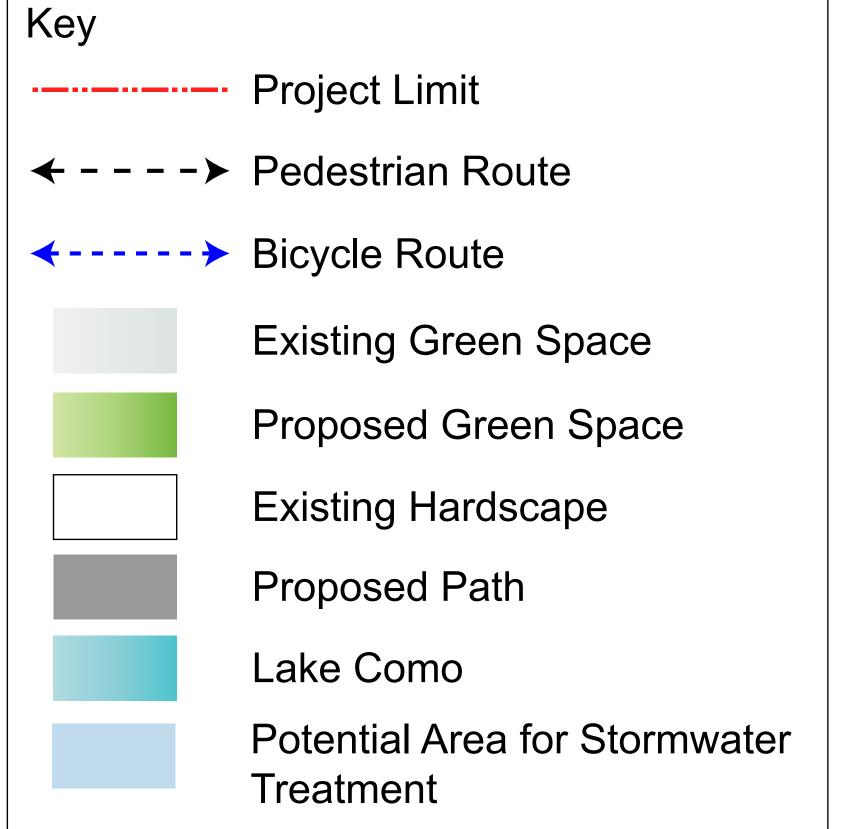


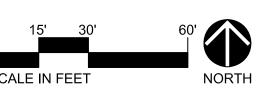
Lakeside Pavilion N Parking Lot | Preliminary Concept Node removed to designate bike & pedestrian trail Trail Repaved Spring 2020 PARKWAY

N. LEXINGTON Key 8' Wide Two-way Bicycle Path TOP OF ICE ELEV = 186.8 FT. ON FEB. 12, 2020 Potential Drop-off Zone Potential Stormwater Treatment

LAKESIDE PAVILION NORTH PARKING LOT PRELIMINARY CONCEPT:

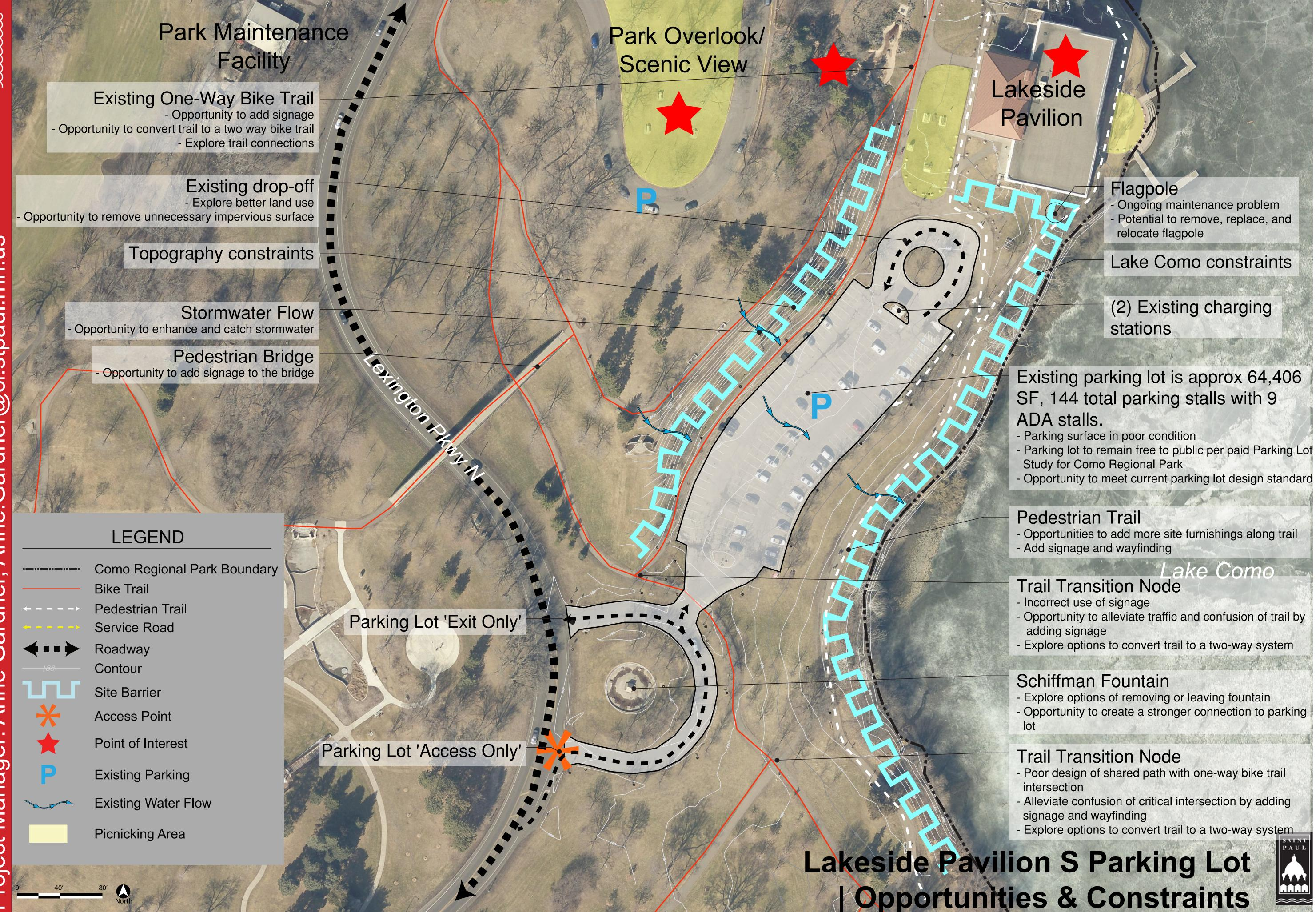
- APPROX. 65 TOTAL PARKING SPACES (77 **EXISTING PARKING)**
- APPROX. 13 NEW SHADE TREES
- TWO DIRECTION TRAFFIC FLOW
- ONE WAY ENTRY/EXIT
- 90° ANGLED PARKING
- PROPOSED TWO-WAY BIKE LANE
- APPROX. 2,345 SF INTERIOR LANDSCAPE (334 SF REQUIRED)









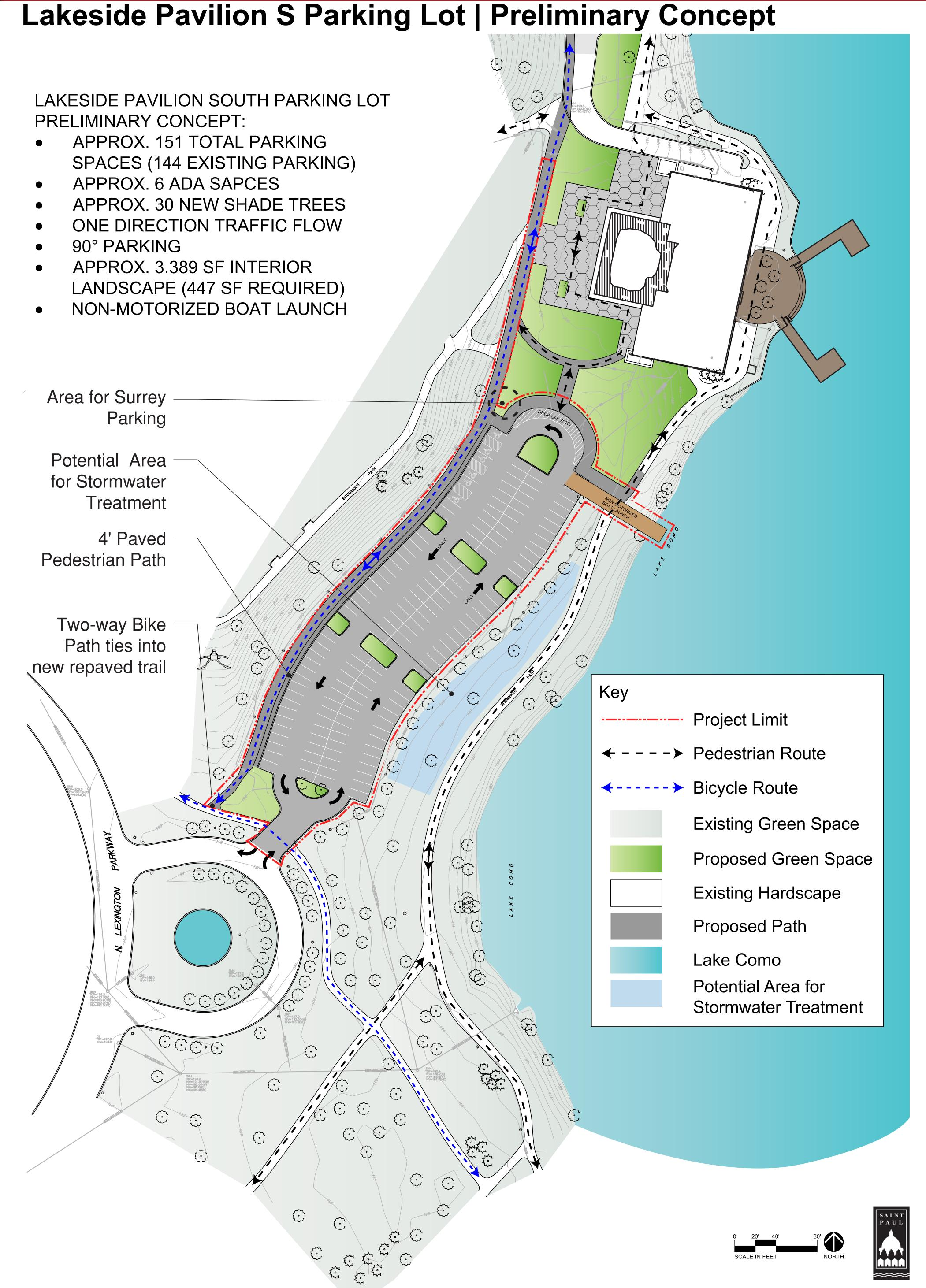


COMO REGIONAL PARK - PARKING IMPROVEMENTS

D10 Land Use Committee Meeting | July 1, 2020

Project Manager: Anne Gardner, Anne.Gardner@ci.stpaul.mn.us





Next Steps

- A) Refine concepts based on comments.
- B) Hire Engineering Consultant
- C) Review plans with CRWD for storm water treatment grant opportunities
- D) Meet with Lancer, Lakeside Pavilion Tenant
- E) Signage/Wayfinding Development
- F) Tentative Schedule:
 - + Summer 2020 Community Outreach and Engagement & Plan Development
 - Explore platform for a digital community outreach
 - + Fall 2020 Site Plan Review
 - + Winter 2020 100% Construction Documents
 - + Early 2021 Bid Project for Construction
 - + Late Summer Fall 2021 Construction

Please visit project website for updates at:

www.stpaul.gov/ComoParkingLots

