# WELCOME!

## SUMMIT AVENUE REGIONAL TRAIL MASTER PLAN DROP-IN ENGAGEMENT - MARCH 2022



NOTE: Slides updated as follow-up to community questions during meeting session




## SUMMIT AVENUE REGIONAL TRAIL MASTER PLAN

## **DROP-IN ENGAGEMENT**

## JOIN US VIRTUALLY OVER YOUR COFFEE OR LUNCH BREAK!







• Session #3: 04/13



Connect with project staff and community members to ask questions and share your ideas for the Summit Ave. Regional Trail Master Plan

12:30-1:00PM



## **PROJECT CONTEXT**



SAINT PAUL

BOLTON & MENK



## SUMMIT AVE. MILL & OVERLAY

- Snelling to Lexington
- Construction 2022

## SUMMIT AVE. RECONSTRUCTION-

- Lexington to Victoria
- Construction 2023



## **GRAND AVE. RECONSTRUCTION**

- Fairview to Snelling
- Construction 2024

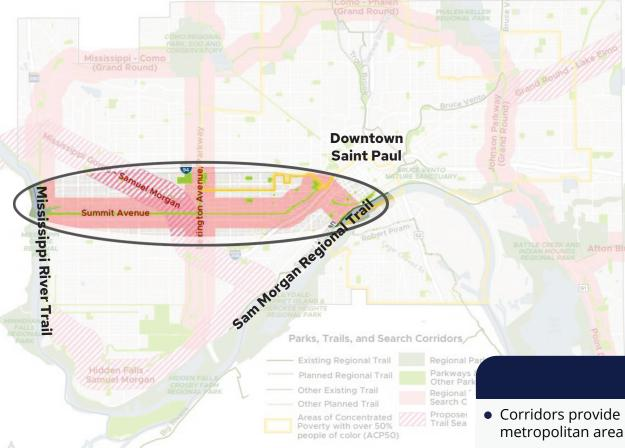
### **REGIONAL TRAIL MASTER PLAN**


- MRB to Sam Morgan: Summit, Kellogg and Eagle Pkwy
- Master Plan Process 2021-2022, unfunded for construction



**Area Projects** 

## **Regional Planning**





#### **Regional Trails**

- Corridors provide recreational opportunities along linear pathways in the metropolitan area
- "Linking Trails" pass through or provide connections among components of the Regional Parks System, local, state, federal recreational facilities, or significant natural resource areas.
- Selected for their ability to intersect with local trail networks, in urban areas many serve as commuting routes for bicyclists in addition to service recreational purposes
- Connects to multiple public interest destinations such as schools, job centers, tourist destinations, historical cultural, architectural building sites, and commercial districts



BOLTON

& MENK

#### **PROJECT DETAILS & BACKGROUND**

- Summit Ave. is an important link in the parks and trails network for the Metropolitan Region.
- The Master Plan process will review Summit Ave. from the river to downtown Saint Paul and develop a guide for future improvements within City right-of-way.
- Planning will focus on the segment from Lexington to Victoria ahead of planned reconstruction.

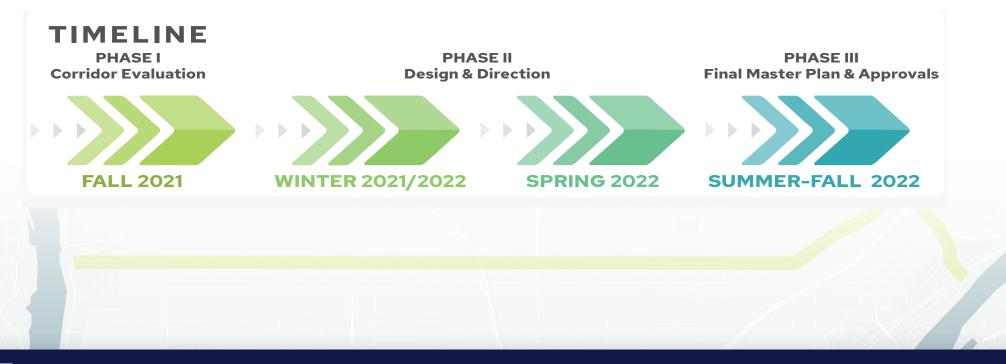
#### WAYS TO ENGAGE

Connect with your

## Join the conversation at www.engagestpaul/summit

#### **PROJECT GOALS**

- Evaluate the feasibility of a regional trail alignment on Summit Ave. to improve recreation experience and safety for all users. (See page 12)
- Identify ways to balance the context of Summit Ave. when modernizing infrastructure.
- Improve connectivity and public access to open space.
- Support the evolving needs of users to create a more resilient, people-oriented corridor.





## COMMUNITY ENGAGEMENT

ike St 3	N 0 V 0 V 0 V 0 V 0 V 0 V 0 V 0 V 0 V 0	art Ave University Marshall Ave Hagoe Ave Laurel Ave	z Marshall Ave	ann Ave
i <i>mun</i> d Blvd	University of St. P	Ashland Ave		Alina S Park Park
West River Parkway		All College United Area All Co	Grand Avecus Grand Grand Gran	B united Harrist

#### SUMMARY OF FEEDBACK THEMES

#### • GREENSPACE

#### **Trees and Canopy**

- » Limiting impacts to trees, focus on preservation
- » Importance of canopy for shade and parkway experience
- » Ash trees/removals and diversity of species

#### **Park Experience & Connections**

- » Importance of the parkway as local park space
- » Open areas for drop-in, passive recreation
- » Connection opportunities to Ayd Mill

#### **Medians & Blvds**

- » Maintaining Open Space in the Medians
- » Boulevard as buffer for pedestrians
- » Multiple minor road crossings of median

#### SAFETY

#### **Crossings & Turning Movements**

- » Minimizing conflicts at intersections
- » Lane transitions, free right-turn, & slip-lanes
- » Mid-block and median crossings at intersections

#### **Traffic & Vehicle Speed**

- » Vehicles exceeding speed limits, passing in bike lanes
- » Confusing median to roadway transition areas
- » Vehicles encroaching on crosswalks

#### **Proximity of Uses**

SAINT PAUL

MINNESOTA

- » More separation between cars, bicycles, and pedestrians
- » Parked cars and door swing conflict with bicycle lanes

**BOLTON** & MENK

#### • FACILITY CONDITIONS

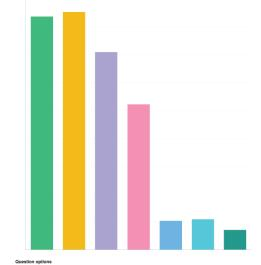
#### Pavement | Roadway & Sidewalk

- » Surface conditions of bituminous are very poor
- » Walkway paver surfaces lift and heave, tripping concerns
- » Wider, 10' walkways east of Dale are highly desirable
- » Snow maintenance conditions inhibit bicycling in lanes
- » Desire for more accessible surfaces, year-round

#### **Unpaved Surfaces**

- » Maintain the dirt path in central median space
- » Unique running experience in the City
- » Charming, quaint experiences, unlike other facilities

Q4 Within the Summit Ave. corridor, which elements are most important to you? (Choose up to three)



Mature tree cancpy and shade
Separation of uses for vehicles, pedestrians, and bicyclists
Conter medians and parkway green spaces
Crossings and intersections
Wayside rest and amenity a
On-street parking
Other (please specify)



## www.engagestpaul.org/summit 💥

## **Regional Connections**





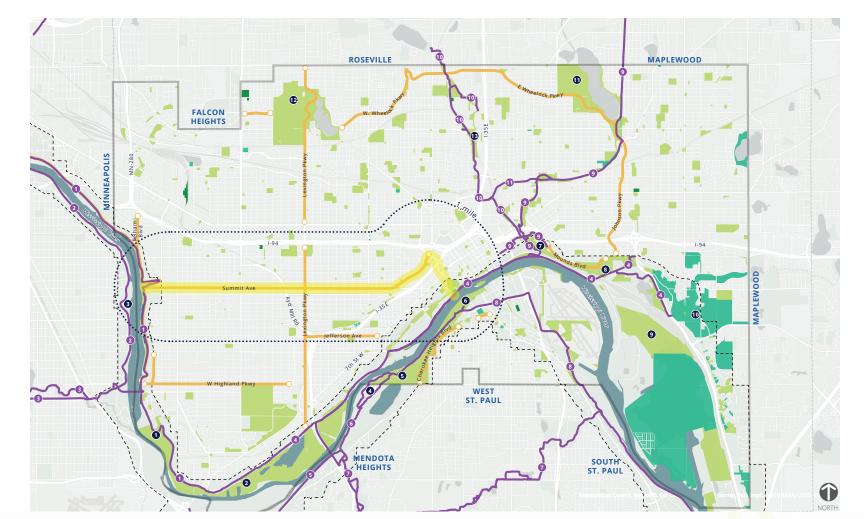
#### Greenspace - Federal

#### Keynotes | Regional Parks

- 1 Hidden Falls
- 2 Crosby Farm
- 3 Mississippi River Gorge
- 4 Lilydale
- G Cherokee
- 6 Harriet Island
- Bruce Vento Nature Sanctuary
- Indian Mounds
- Pig's Eye
- Battle Creek
- Phalen
- Como
- Trout Brook Nature Sanctuary

#### Keynotes | Regional Trails

- Mississippi River Gorge (East River Parkway)
- Mississippi River Gorge (West River Parkway)
- 6 Minnehaha Parkway
- 4 Sam Morgan
- 6 Big Rivers
- 6 Lilydale
- River to River Greenway
- 8 Robert Piram
- Ø Bruce Vento
- 10 Trout Brook
- Phalen Boulevard







## **ANALYSIS MAPPING**

## Greenspace





## **Canopy and Greenspace Maps available at**

## www.engagestpaul.org/summit 💥



#### Legend

SAINT PAUL

MINNESOTA

Summit Ave Roadway Median

City of St. Paul Parkland

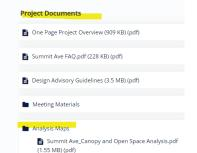
Summit Ave Corridor Boulevard

Existing Bike Trail

BOLTON

**Building Footprint** 


	Tree Structural Root Zone		
	Tree Critical Root Zone		
	Landmark Tree		
)	Ash Tree		







SAINT PAUL



AINT PAUL

BOLTON

#### Trail Design Feasibility Approach

- Minimize impacts to existing greenspace, including trees in the medians and boulevards and identify opportunities to increase pervious surface and softscape where possible.
- Evaluate areas of existing pavement: Surface conditions, widths, function, & utilization
- Identify options that reorganize space for minimum and preferred widths that can meet trail design standards, increase safety, and accessibility corridor-wide.
- Review typical intersections and transitions to enhance crossing safety
- Evaluate historic character of Summit Corridor and any effects from proposed alignments



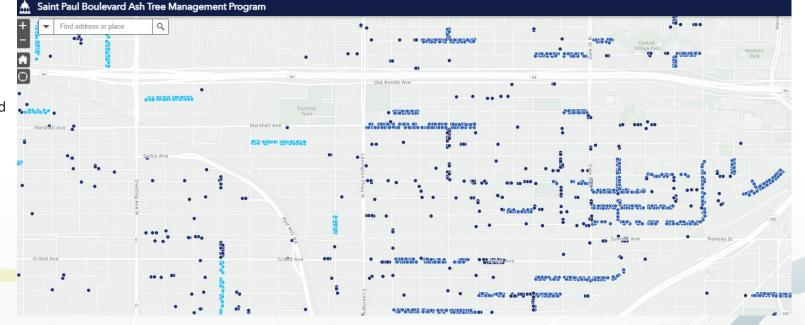
## **Resources: City Forestry**

## Landmark Tree Program

## •2010 Park and Street Tree Master Plan

## Ash Tree Management Program





#### **Interactive Map Online: HERE**

**3-Year Replacement Plan\*** Year 1: Tree Removal Year 2: Stump Removal Year 3: Replanting

\*Construction projects with ash would fast track since Ash replacement is required as part of a street project



# Q/A & DISCUSSION





## Next Steps...

- Spring Design and Technical Advisory Committee Meetings
- •Analysis Mapping and Trail Design Concepts
- Drop-in Engagement Session #3, April 13th 12:30-1:00pm





# THANK YOU!



#### **PROJECT CONTACT**

#### Mary Norton (She/Her)

Landscape Architect | Project Manager City of Saint Paul Parks and Recreation mary.norton@ci.stpaul.mn.us | 651-266-6407

