## GROUP A - BLUE Single Median

**TAC MEETING #1** 

FEBRUARY 4, 2022 BREAK OUT SESSION DISCUSSION

1 minute Quick Post: First word that comes to mind when you hear the phrase "trail experience?" good pleasant Comfortable funded continuous visuals maintained physical easy to space for destination SMOOth navigate all users year lighting relaxing round usage

Typical Roadway Sections

207 KDM Single Median

Typical Roadway Sections

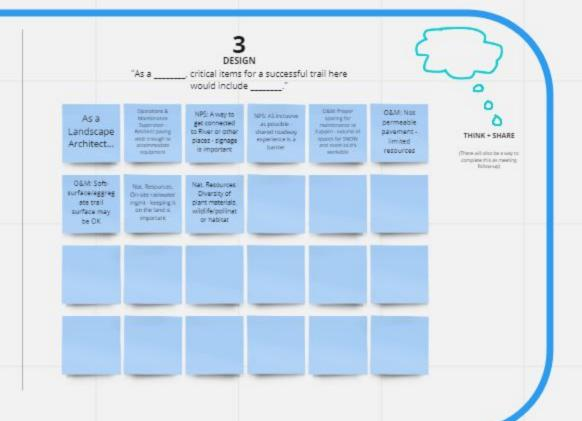
207 KDM Single Median

Typical Roadway Sections

207 KDM Single Median

Typical Roadway Sections

T

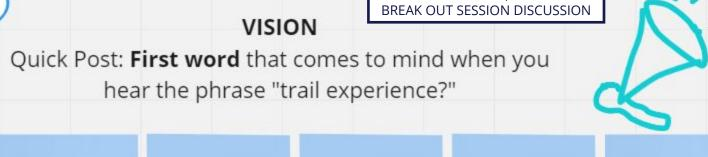


1 minute

## VICI

## **TAC MEETING #1**

FEBRUARY 4, 2022 BREAK OUT SESSION DISCUSSION



Comfortable

wellmaintained

continuous

pleasant visuals good signage

funded

uninterrupted

physical space for all users

destination

smooth

safe

easy to navigate

relaxing

nonmotorized FUN

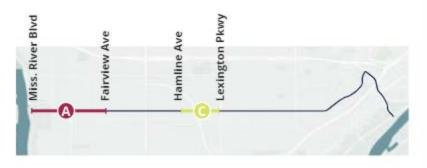
good sightlines

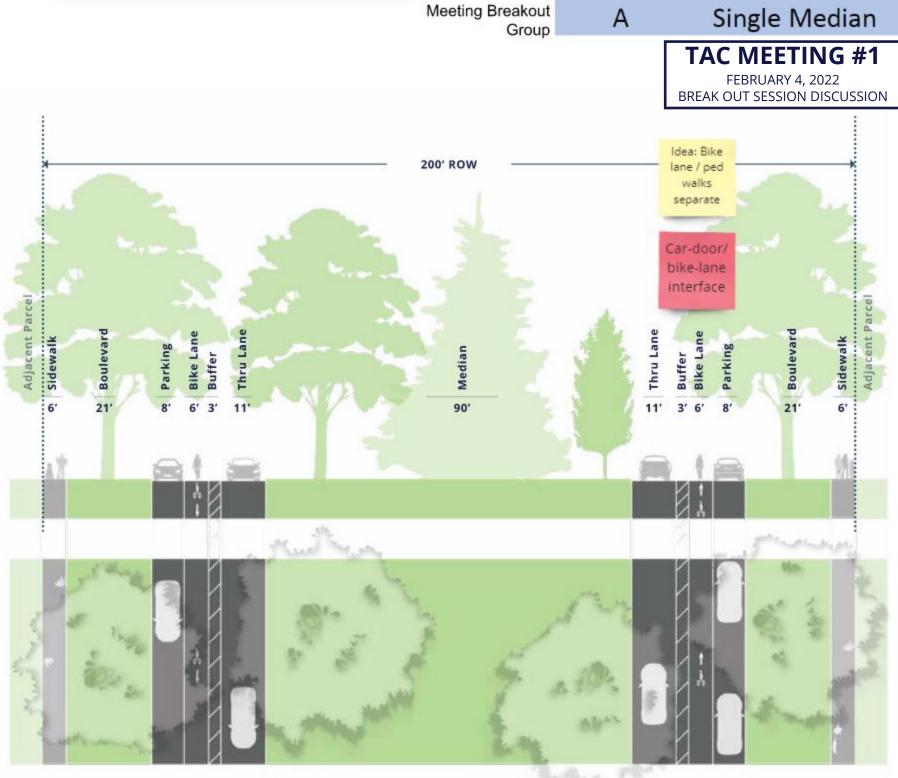
lighting

year round usage

### **Typical Roadway Sections**

200' ROW, Single Median





**TAC MEETING #1 FEBRUARY 4, 2022** DESIGN BREAK OUT SESSION DISCUSSION "As a \_\_\_\_\_, critical items for a successful trail here would include \_\_\_\_\_." O&M: Proper Operations & O&M: Not NPS: A way to NPS: AS inclusive Asa Maintenance spacing for permeable get connected as possible -Supervisor maintenance to Landscape Resilient paving to River or other shared roadway happen - volume of pavement -THINK + SHARE wide enough to spaces for SNOW experience is a places - signage limited Architect... accommodate and room so it's barrier is important resources workable equipment (There will also be a way to complete this as meeting follow-up) O&M: Soft-Nat. Resources: Nat. Resources: surface/aggreg Diversity of On-site rainwater ate trail plant materials, mgmt - keeping it on the land is wildlife/pollinat surface may important or habitat be OK



- Bike & Ped Facilities for a Regional Trail = Above the curb
- Maintenance = Standard level of service
- Blvd Impacts = Limit within 8-10' of trees

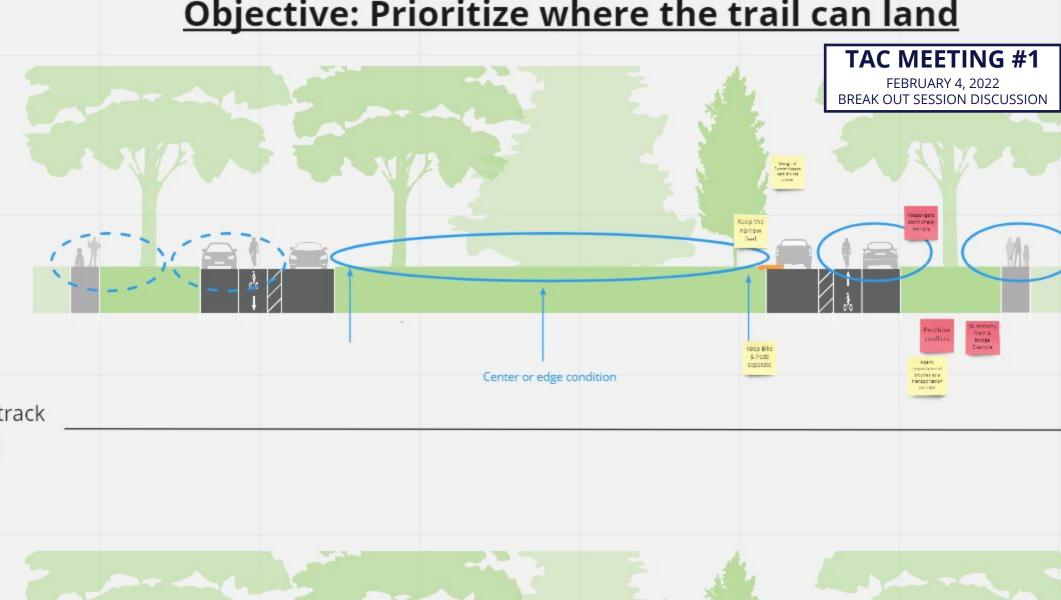
## **Critical Feedback**

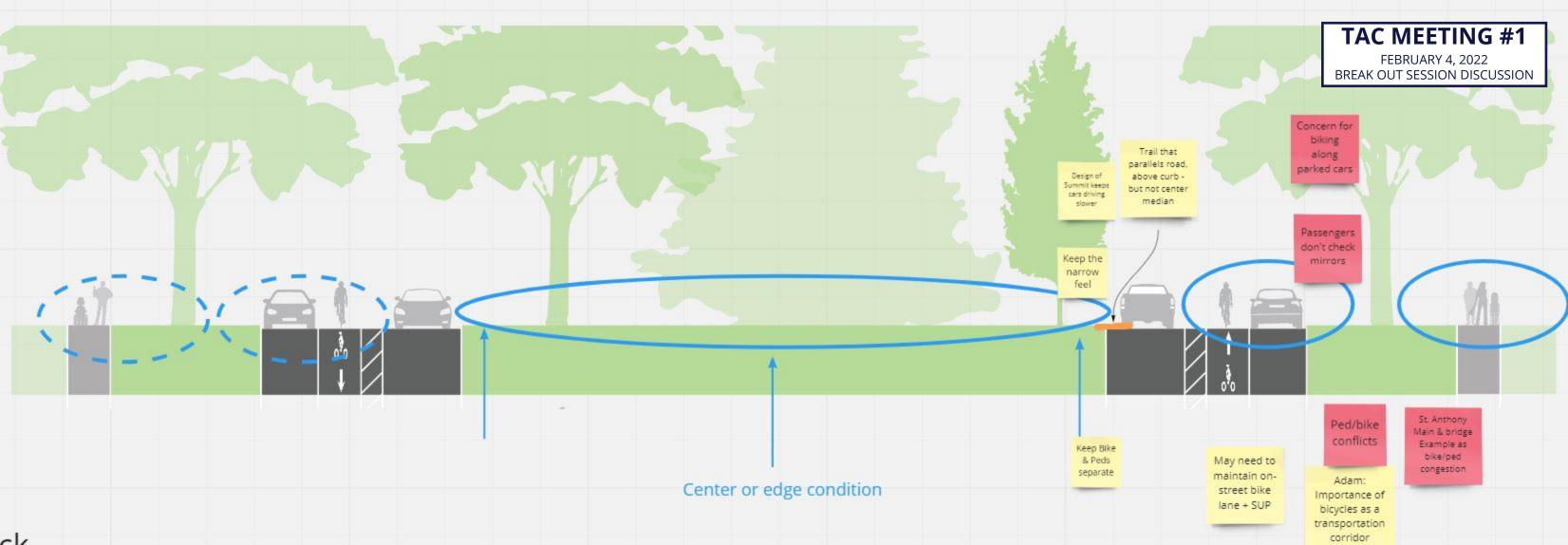
- Multi-Use Scenario Vs. Separate Bike & Ped Realms
- IF Separated: (2) One-Way cycle track Vs. (1) Two-Way cycle track
- Facility in the median or not
- · Parking Restrictions & removal

Look to reduce parking near intersections for clear sight lines

Parking removal promotes other modes of transportation Roger: Prefers separate facilities - user preference for conflicts

Karen K.: Prefers separate facilities - user preference for conflicts





## <u>Precedents</u>



#### **TAC MEETING #1**

BREAK OUT SESSION DISCUSSION



Off-center trail - example Victory Mem. Pkwy


















Summit & Cretin



Summit & MRB



Summit & Dewey



Summit & Wheeler

Are there utilities under the main median? Or is this largely free of utilities?



Important for understanding impacts / reconstruction versus outbound/street condition MCES: 60x72 RCP tunnel along Exchange and crossing Summit closer to downtown

#### **TAC MEETING #1**

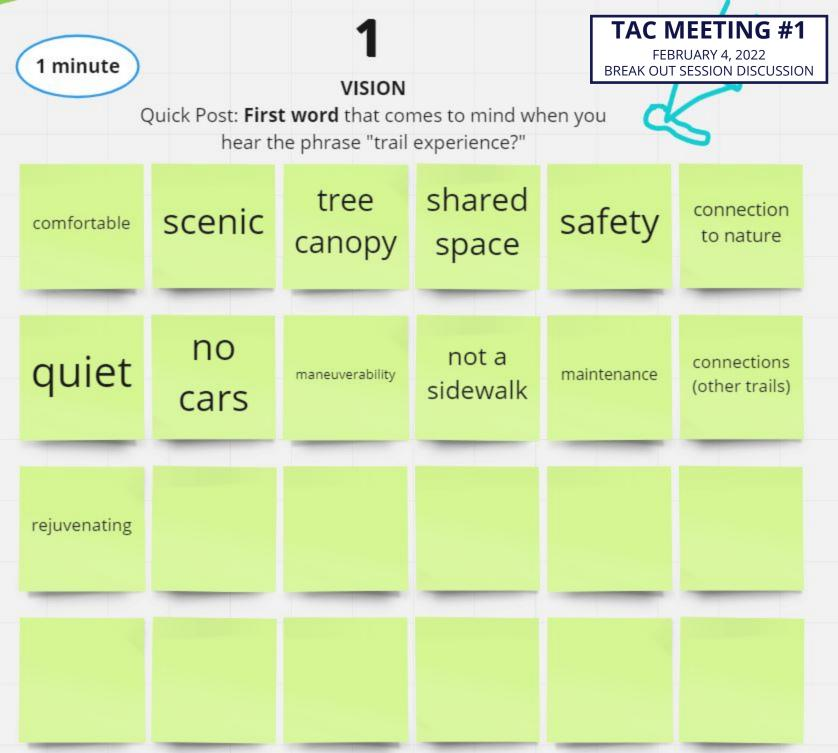
# GROUP B - GREEN Double Median

TAC MEETING #1



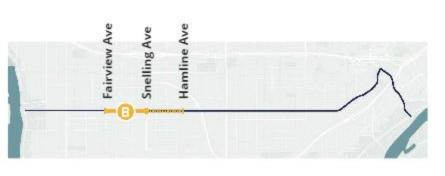


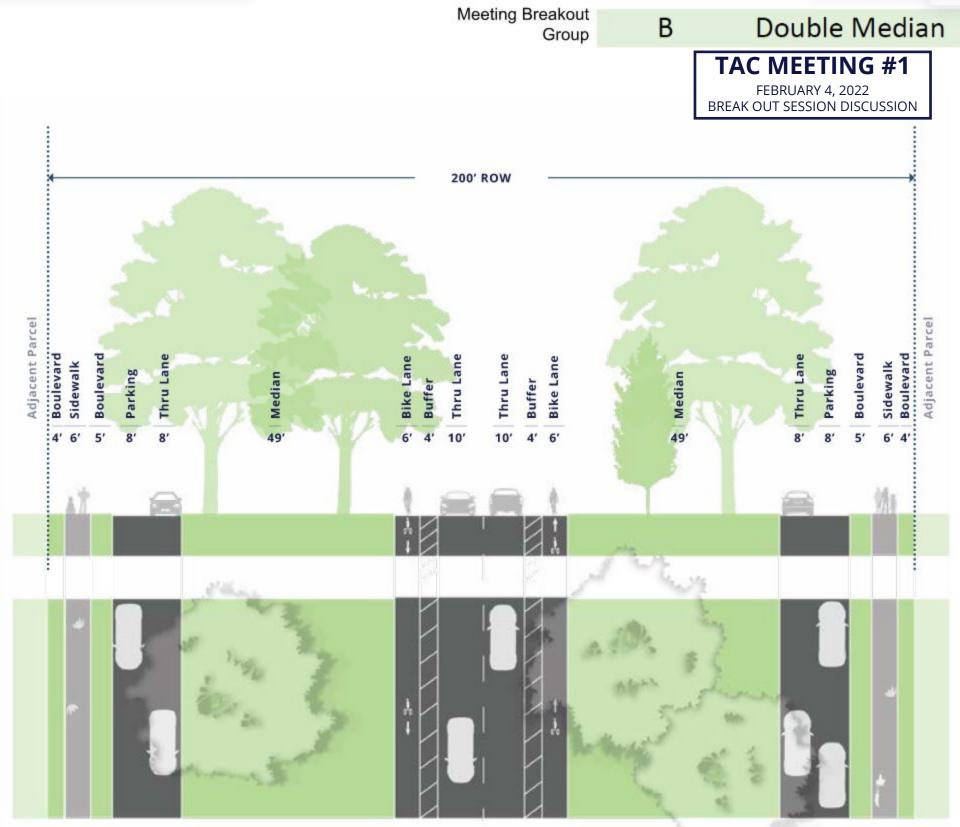




## **Typical Roadway Sections**

200' ROW, Double Median





park like but better than a parkway

## 3

#### DESIGN

"As a \_\_\_\_\_, critical items for a successful trail here would include \_\_\_\_."

FEBRUARY 4, 2022
BREAK OUT SESSION DISCUSSION

bike plan update survey - separate and safe spaces, maintenance of pavement, winter maintenance, yearround use

"As a Civil Engineer... Operations &
Maintenance
Supervisor Resilient paving,
wide enough to
accommodate
equipment

connections to transit, multi-modal connections

planner enough width for walkers and bikers civil engineer visibility of vulnerable users from vehicles stormwater
specialist preservation of
existing trees and
greenspace,
minimization of new
pavement

THINK + SHARE

(There will also be a way to

complete this as meeting follow-up)

MnDOT ped and bike professional safety improvements at crossing, specifically at Snelling trail user convenient connections to entry/exit points on trail civil engineer - not overbuilding the system, not trying to put all facilities everywhere, think of a sustainable maintenance plan neighbor acknowledgement
of land use of
neighboring
properties, how trail
will impact those
neighbors

resident preservation of character and feel

median, canopy, feeling of being in nature in urban area, width of corridor

cyclist/runner - wayfinding trail user space for snow - current bike lane is covered in snow naracter are

4

## Objective: Prioritize where the trail can land

TAC MEETING #1

FEBRUARY 4, 2022 BREAK OUT SESSION DISCUSSION

## <u>Baseline</u>

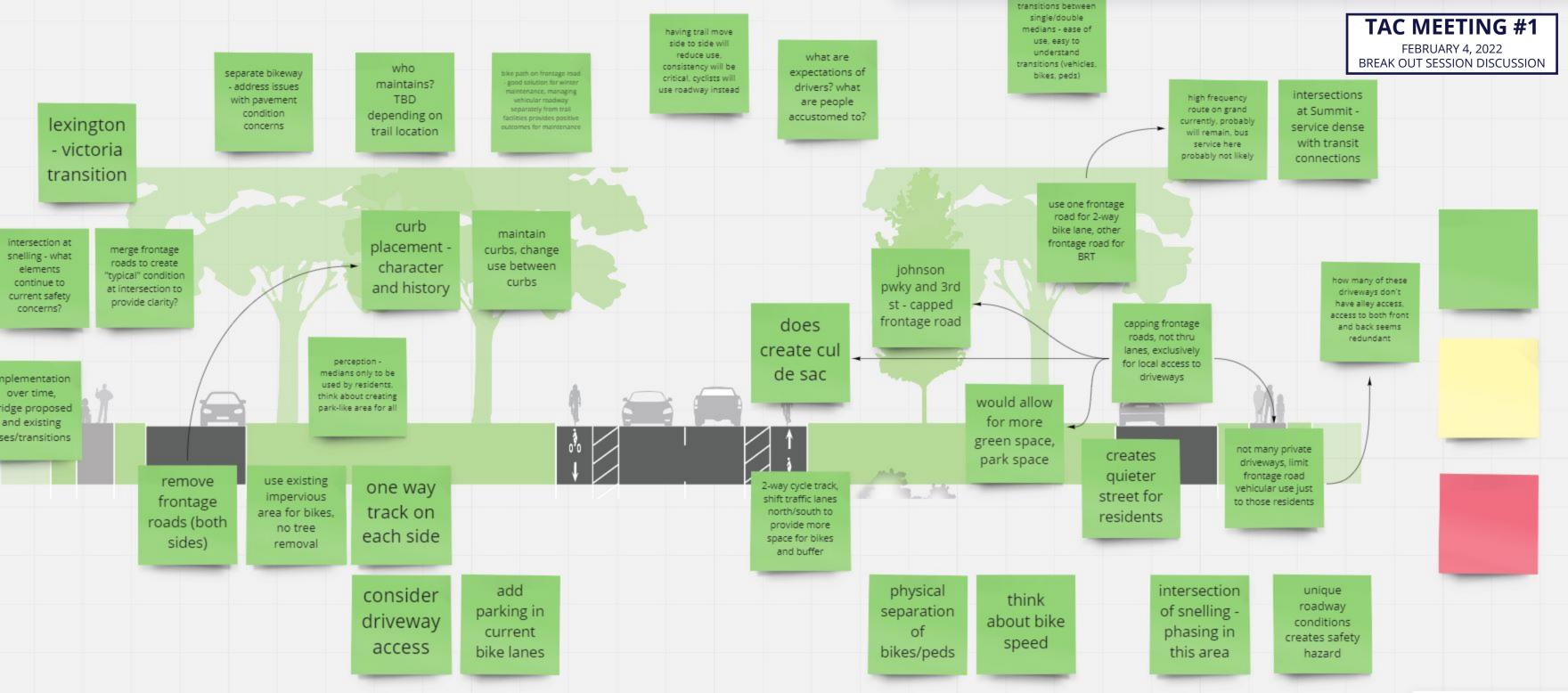
- Bike & Ped Facilities for a Regional Trail = Above the curb
- Maintenance = Standard level of service
- Blvd Impacts = Limit within 8-10' of trees

## **Critical Feedback**

- · Multi-Use Scenario Vs. Separate Bike & Ped Realms
- IF Separated: (2) One-Way cycle track Vs. (1) Two-Way cycle track
- Facility in the median or not
- Parking Restrictions & removal



xpectations of



## **Precedents**

### **TAC MEETING #1**













## **Existing Conditions**

#### **TAC MEETING #1**



Summit & Snelling



Summit & Wheeler



Summit & Snelling



Summit & Fry/Macalaster

## GROUP C - ORANGE No Median

#### **TAC MEETING #1**



1 minute

1

#### VISION

BREAK OUT SESSION DISCUSSION

**TAC MEETING #1** 

FEBRUARY 4, 2022

Quick Post: **First word** that comes to mind when you hear the phrase "trail experience?"

Recreational	efficient	Off- Road	Nature	Leisure	accessible
				comfortable	regional

## **Typical Roadway Sections**

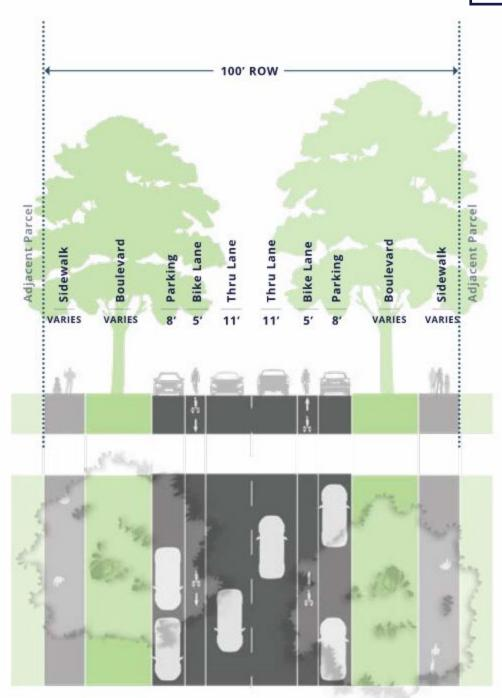
100' ROW, No Median



Meeting Breakout Group

No Median

**TAC MEETING #1** 



#### DESIGN

"As a \_\_\_\_\_, critical items for a successful trail here would include ."

**TAC MEETING #1** 

FEBRUARY 4, 2022 **BREAK OUT SESSION DISCUSSION** 

Preservationist

- sensitive

design,

interpretation

opportunities

Separate for

ped and bikes

- spaces safe &

comfortable

for both

THINK + SHARE

(There will also be a way to complete this as meeting follow-up)

As a planner...

Landscape Architect... green space b/t cars and trail, maintain canopy 'rooms' created within the public realm

Planner space between roadway and trail - some kind of barrier

Trail user don't really feel safe currently

Bike - wide

width allow

people to

pass

Pedestrian separate space for ped and bikes

Clear (user

wayfinding comfort)

setbacks, road itself is historic feature of district. Character defining.

Historic perspective

- houses, lawns,

..context sensitive to hisoric context. - invite people to experienc while protecting

Form of Barrier

...connecting

greenspace -

design/construc

tion to support

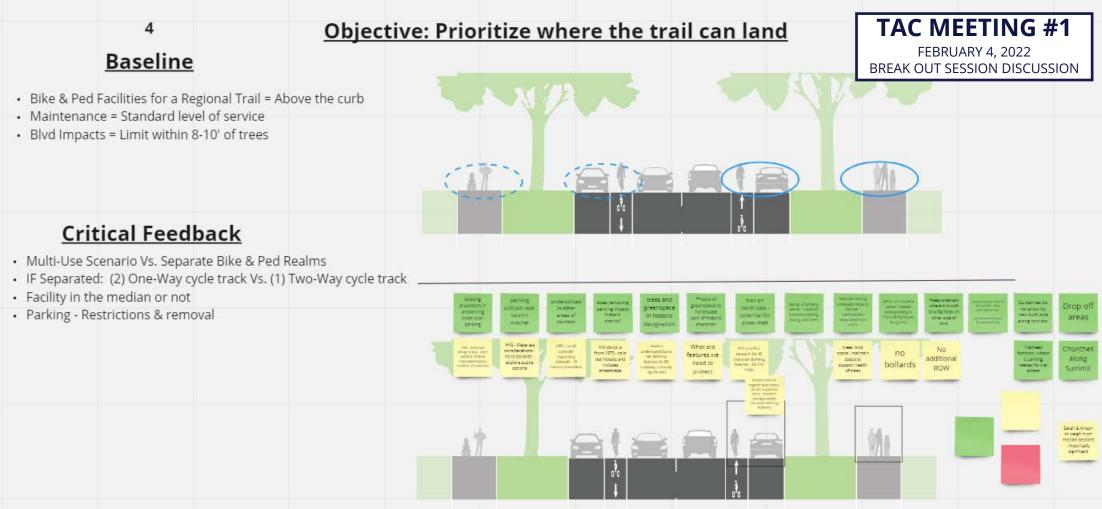
green space

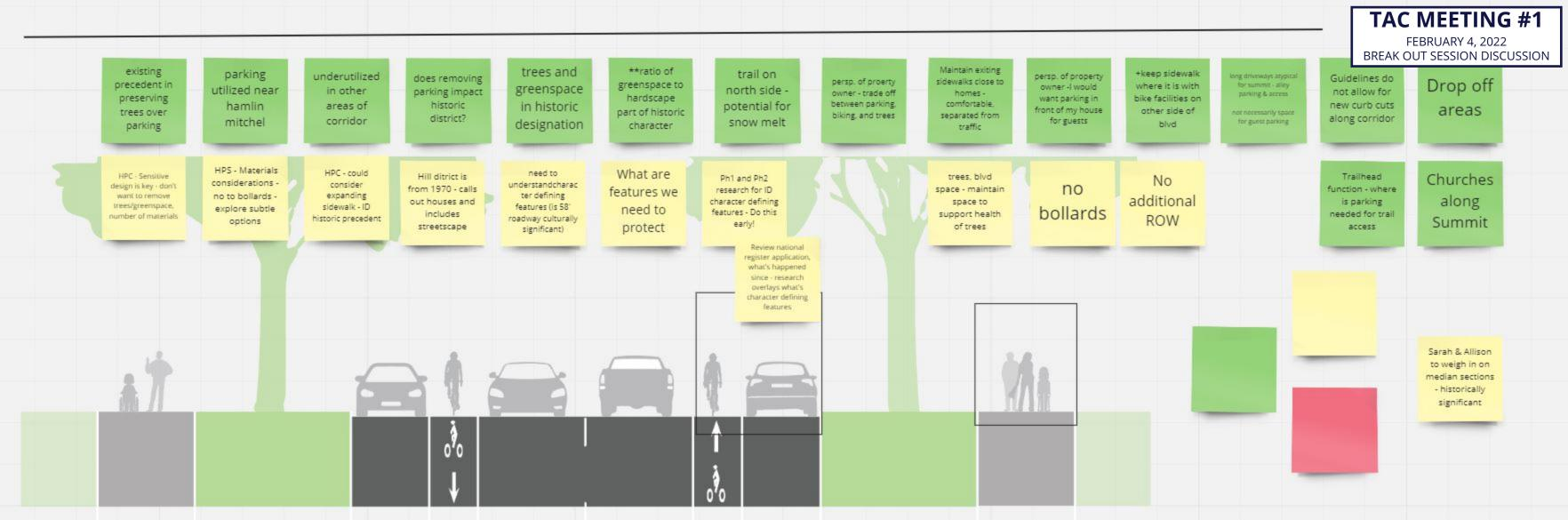
MCS - recreational users and commute/training users - passing needs are hard to accomodate in lane space

MCS - Canopy of large blvd trees is essential element to Summit Ave experience

TK - Barrier between trail and roadway

Green space, tree canopy





## <u>Precedents</u>





















Summit & Lexington



TAC MEETING #1

FEBRUARY 4, 2022
BREAK OUT SESSION DISCUSSION

Summit & Milton



Summit & Dale Summit & Ramsey

#### **TAC MEETING #1**

FEBRUARY 4, 2022 MEETING CHAT DISCUSSION

#### 12:53:26 From Merritt Clapp-Smith (CAAPB) to Everyone:

You have collected a lot of good information.

12:59:21 From barbaram to Everyone:

nature

12:59:27 From Merritt Clapp-Smith (CAAPB) to Everyone:

off road

13:00:17 From Bruce Engelbrekt to Everyone:

leisure

13:00:34 From Sarah Beimers to Everyone:

accessible

13:49:33 From Adam Robbins to Everyone:

How long is section A?

13:51:24 From barbaram to Everyone:

11,000 vehicles per day on segment between Lexington to Victoria

13:55:42 From Brent Christensen to Everyone:

winning the "door prize"

13:58:17 From Cody Christianson | Bolton & Menk to Everyone:

To Adam's question: Section A goes from MRB to Fairview (1.1 mi) and Sartoga to Lexington (0.9 mi)

13:59:15 From Jimmy Shoemaker (he/him) to Everyone:

and no tree impact!

14:00:22 From Luis Flores, Ramsey Co. to Everyone:

Great discussion! Thank you. Gotta run.

14:01:07 From Merritt Clapp-Smith (CAAPB) to Everyone:

Very good meeting. Thank you. Nice use of Miro. :)

14:04:03 From barbaram to Everyone:

need to leave, thank you!

14:05:01 From Mike Samuelson (MnDOT) to Everyone:

thanks all, need to head out but appreciate the good conversation

14:08:00 From Merritt Clapp-Smith (CAAPB) to Everyone:

We need to invite an alternative for 'paving the way'.

14:08:10 From Tracey Kinney (she/her) Met. Co to Everyone:

Thanks!!

14:08:13 From Merritt Clapp-Smith (CAAPB) to Everyone:

\*invent

14:08:23 From jorgensz to Everyone:

Thanks everyone!