## **DESIGN ADVISORY COMMITTEE (DAC)**

#### **City of Saint Paul**

Parks and Recreation

Civil Engineering & Street Design | Barb Mundahl Transportation Planning & Safety | Reuben Collins

Bolton & Menk, Inc. —

**Summit Hill Association** 

CapitolRiver Council

Macalester-Groveland Community Council

Union Park District Council

Summit-University Planning Council

Friends of Saint Paul and Ramsey County Parks and Trails

Saint Paul Environmental and Outdoor Education Program

Disability Hub MN

Saint Paul Bicycle Coalition

Summit Avenue Residential Preservation Association (SARPA)

Grand Ave. Business Association

Rondo Center of Diverse Expression

Saint Paul Youth Commission

Lexington-Hamline Community Council

Governor's Residence

Summit Manor Reception House

University of St. Thomas

Macalestar College

Saint Paul College

Ramsey Middle School

Mitchell Hamline School of Law

House of Hope Presbyterian Church

Saint Paul's Cathedral

Mary Norton ..... Brett Hussong Katie Hamerlinck

Scott McBride Maddie Dahlheimer Cody Christianson Mikaela Isaacson

**PROJECT CONTACT** 

Mary Norton (She/Her)

Landscape Architect | Project Manager City of Saint Paul Parks and Recreation mary.norton@ci.stpaul.mn.us | 651-266-6407





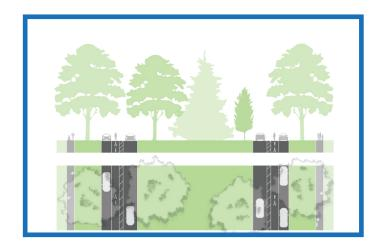
### **VISION**

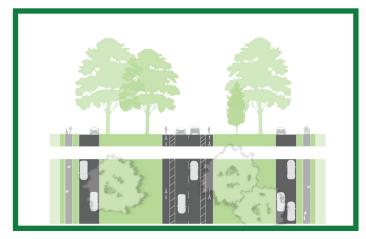
#### **DAC MEETING #1**

FEBRUARY 15, 2022

## **Breakout Rooms**

- GROUP A Blue: Single Median
- Group B Green: Double Median
- Group C Orange: No Median



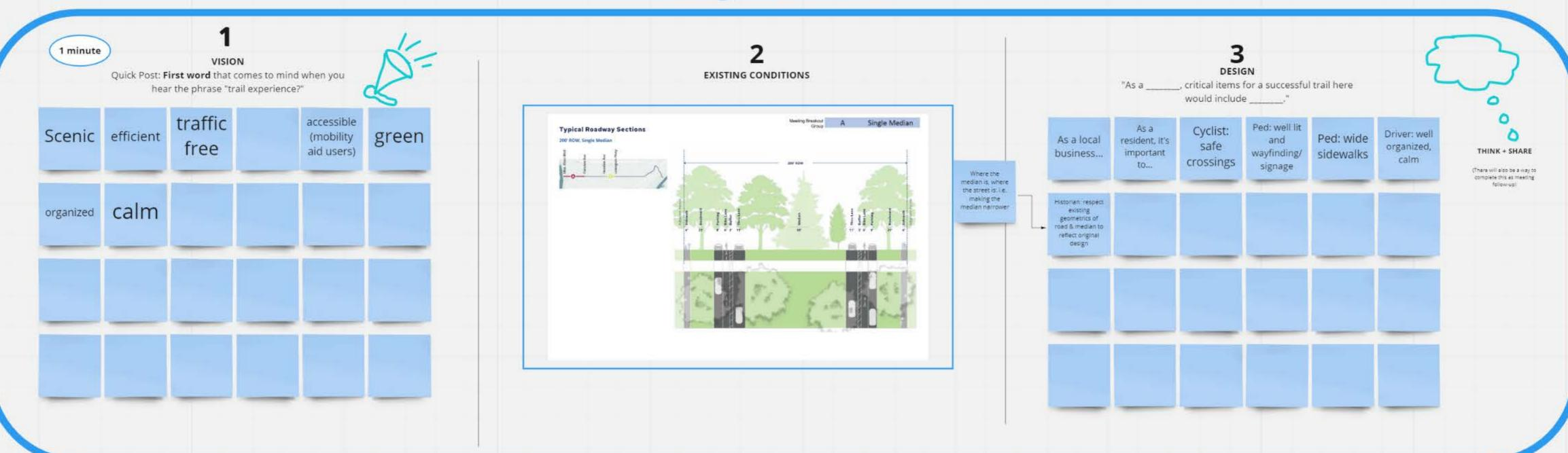








## GROUP A - BLUE Single Median



1 minute

1

**DAC MEETING #1** 

FEBRUARY 15, 2022 BREAK OUT SESSION DISCUSSION

#### VISION

Quick Post: **First word** that comes to mind when you hear the phrase "trail experience?"



Scenic efficient

traffic free

accessible (mobility aid users)

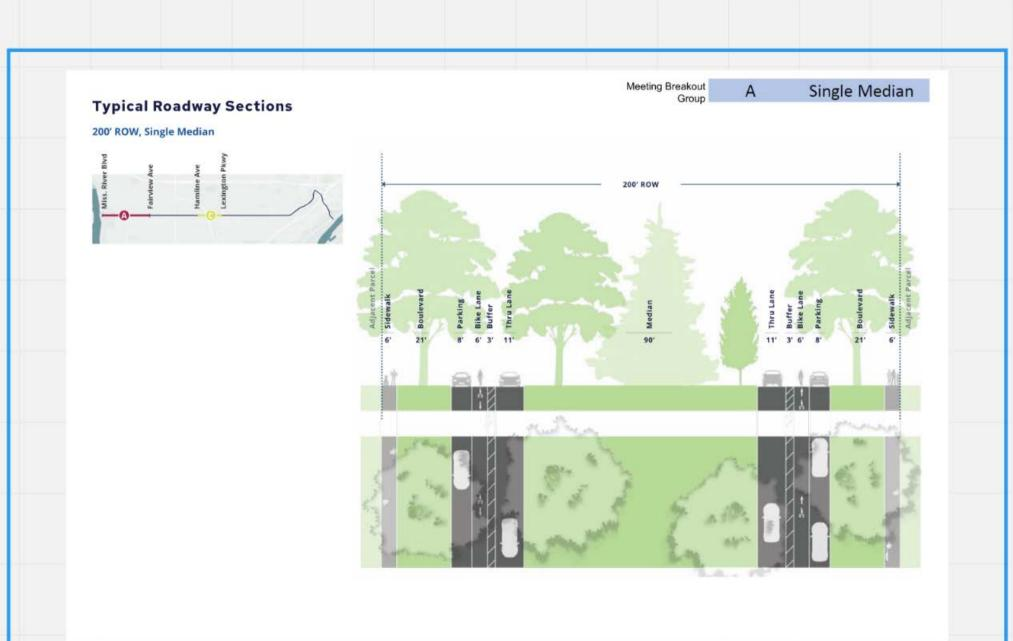
green

organized

calm

## 2 EXISTING CONDITIONS

#### **DAC MEETING #1**



		"As a	DESIGNATION OF THE PROPERTY OF	for a successful	trail here	5	DAC MEETING #1  FEBRUARY 15, 2022 BREAK OUT SESSION DISCUSSION
Where the median is, where the street is: i.e. making the median narrower	As a local business	As a resident, it's important to	Cyclist: safe crossings	Ped: well lit and wayfinding/ signage	Ped: wide sidewalks	Driver: well organized, calm	THINK + SHARE  (There will also be a way to complete this as meeting follow-up)
	Historian: respect existing geometrics of road & median to reflect original design						

## **Baseline**

- Bike & Ped Facilities for a Regional Trail = Above the curb
- · Maintenance = Standard level of service
- Blvd Impacts = Limit within 8-10' of trees

#### **Critical Feedback**

- Multi-Use Scenario Vs. Separate Bike & Ped Realms
- IF Separated: (2) One-Way cycle track Vs. (1) Two-Way cycle track
- Facility in the median or not
- Parking Restrictions & removal

**Team** Reporter?

## Objective: Prioritize where the trail can land

#### DAC MEETING #1





#### **Precedents**



#### **DAC MEETING #1**











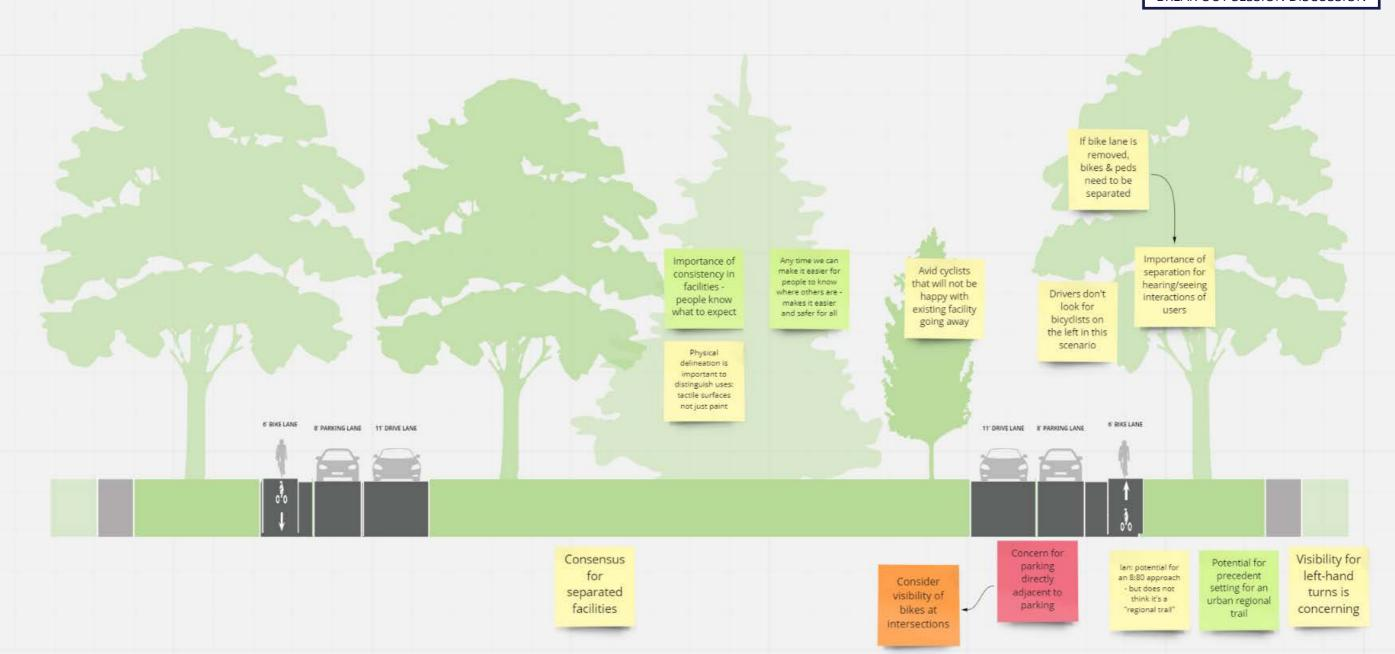






## **Section Builder**

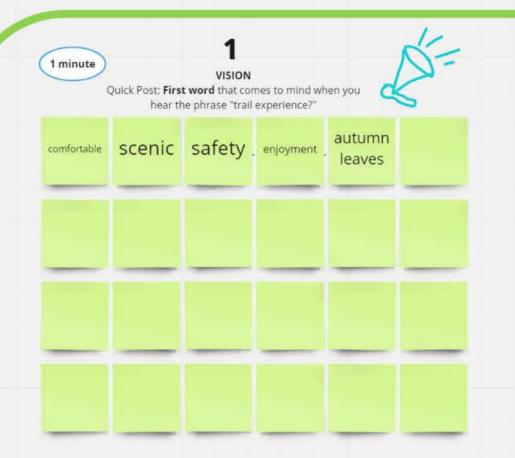
#### **DAC MEETING #1**



# GROUP B - GREEN Double Median

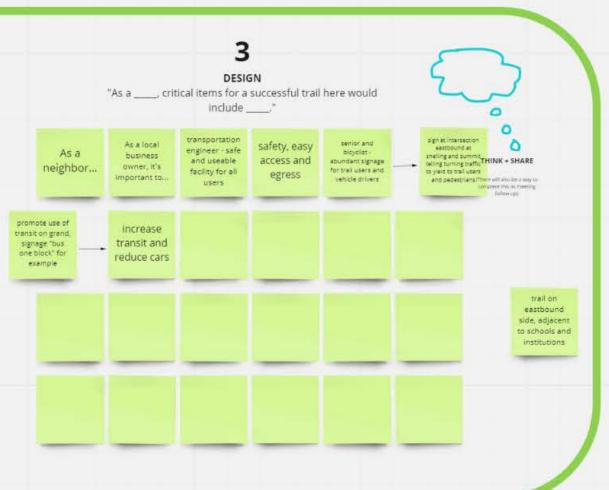
DAC MEETING #1

FEBRUARY 15, 2022 BREAK OUT SESSION DISCUSSION



2 EXISTING CONDITIONS





1 minute

DAC MEETING #1

FEBRUARY 15, 2022 BREAK OUT SESSION DISCUSSION

#### VISION

Quick Post: **First word** that comes to mind when you hear the phrase "trail experience?"

comfortable scenic safety enjoyment autumn leaves	rical the piliase trail experience:						
	comfortable	scenic	safety	enjoyment			

#### DAC MEETING #1

FEBRUARY 15, 2022 BREAK OUT SESSION DISCUSSION

# Meeting Breakout Group В Double Median **Typical Roadway Sections** 200' ROW, Double Median

**DAC MEETING #1** FEBRUARY 15, 2022 **BREAK OUT SESSION DISCUSSION** DESIGN "As a \_\_\_\_\_, critical items for a successful trail here would include \_\_\_\_." transportation sign at intersection senior and As a local safety, easy eastbound at engineer - safe bicyclist -As a business snelling and summit telling turning traffic THINK + SHARE and useable access and abundant signage neighbor... owner, it's for trail users and facility for all to yield to trail users egress important to... vehicle drivers and pedestrians (There will also be a way to users complete this as meeting follow-up) promote use of increase transit on grand, transit and signage "bus one block" for reduce cars example trail on eastbound side, adjacent to schools and institutions

## Objective: Prioritize where the trail can land

DAC MEETING #1

FEBRUARY 15, 2022 BREAK OUT SESSION DISCUSSION

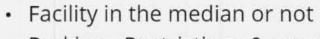
## **Baseline**

- Bike & Ped Facilities for a Regional Trail = Above the curb
- · Maintenance = Standard level of service
- Blvd Impacts = Limit within 8-10' of trees

## **Critical Feedback**

Multi-Use Scenario Vs. Separate Bike & Ped Realms

• IF Separated: (2) One-Way cycle track Vs. (1) Two-Way cycle track



thoughts about

use of trail

Parking - Restrictions & removal

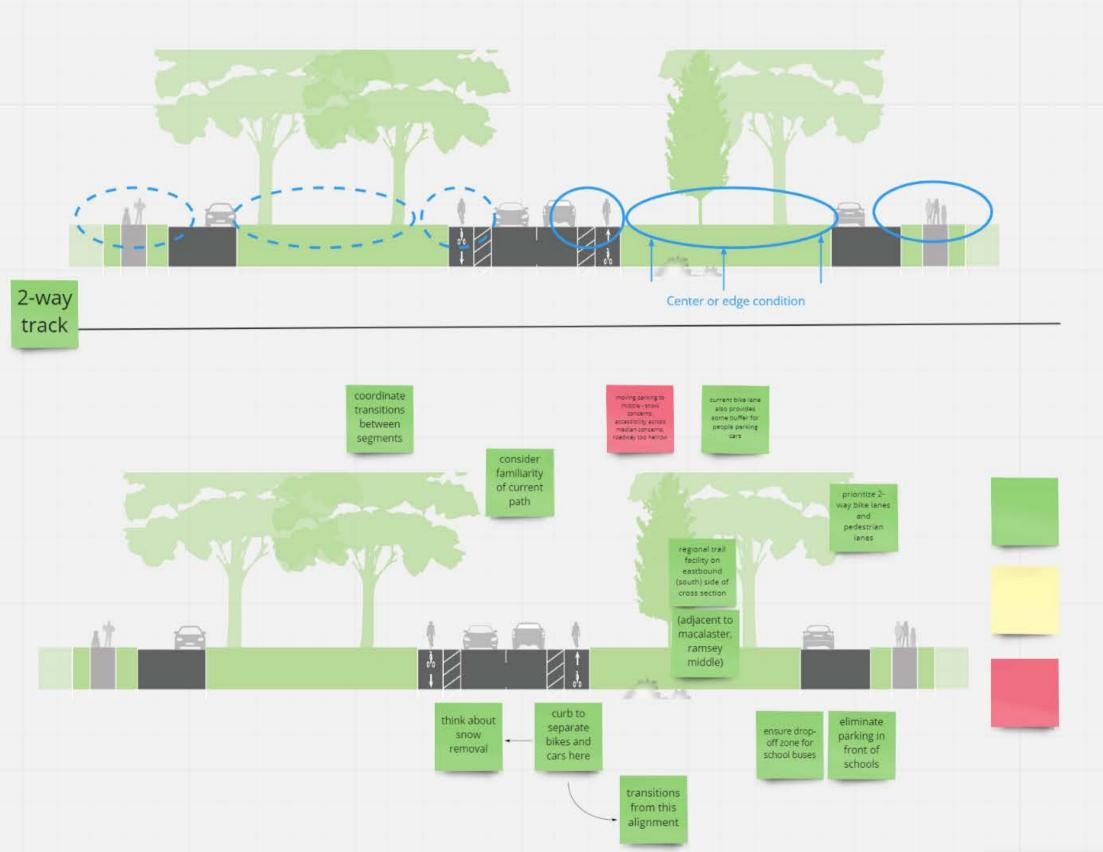
facility on existing frontage roads?

Team

Reporter?



separate



## **Precedents**





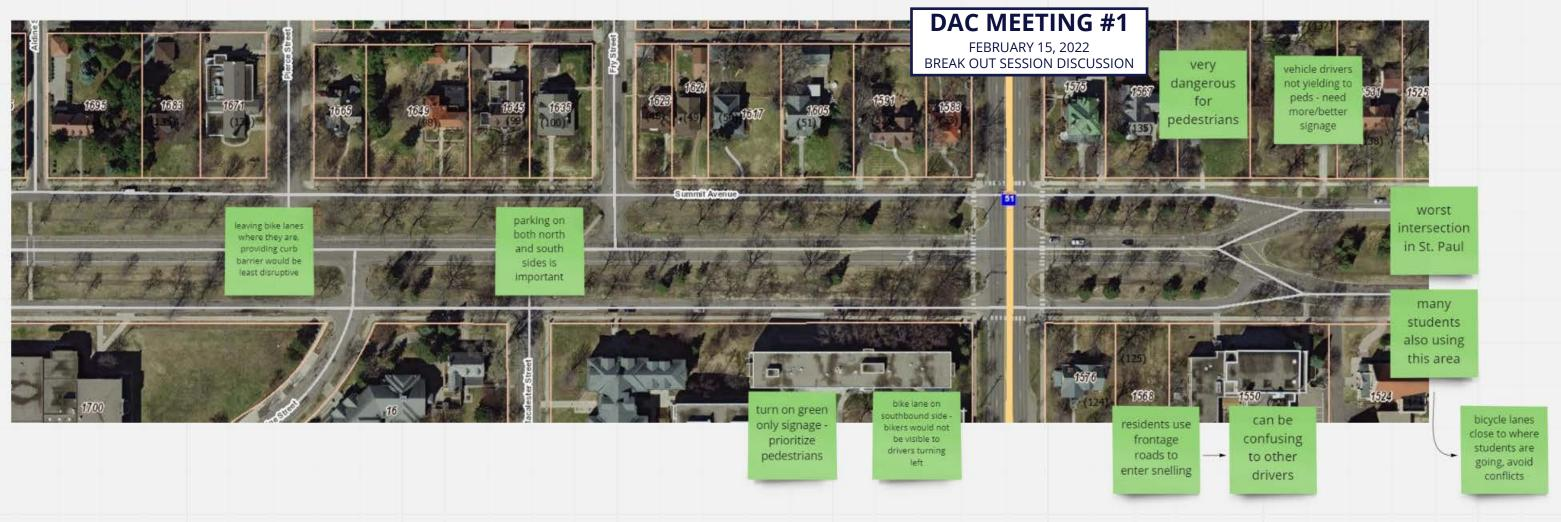










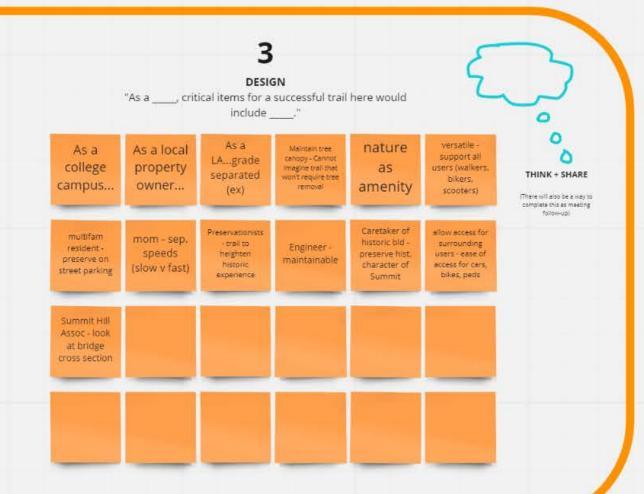


## GROUP C - ORANGE No Median

DAC MEETING #1







1 minute

1 VISION DAC MEETING #1

FEBRUARY 15, 2022 BREAK OUT SESSION DISCUSSION

Quick Post: **First word** that comes to mind when you hear the phrase "trail experience?"

Comfortable	Scenic	Walking	multimodal	nature	rural
safe	quality	experience			

#### **DAC MEETING #1**

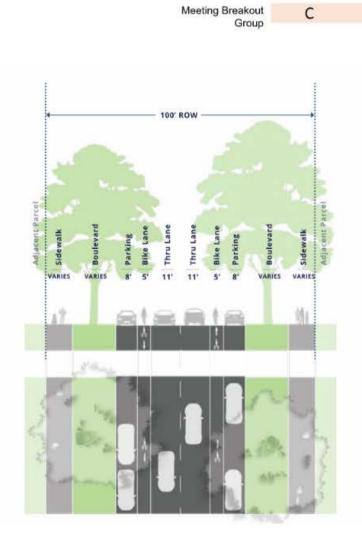
FEBRUARY 15, 2022 BREAK OUT SESSION DISCUSSION

No Median

#### **Typical Roadway Sections**

100' ROW, No Median





#### DESIGN

"As a \_\_\_\_, critical items for a successful trail here would include \_\_\_\_."

**DAC MEETING #1** FEBRUARY 15, 2022 **BREAK OUT SESSION DISCUSSION** 

As a college campus... As a local property owner...

Asa LA...grade separated (ex)

Maintain tree canopy - Cannot imagine trail that won't require tree removal

nature as amenity

versatile support all users (walkers, bikers, scooters)

THINK + SHARE

(There will also be a way to complete this as meeting follow-up)

multifam resident preserve on street parking

mom - sep. speeds (slow v fast) Preservationists - trail to heighten historic experience

Engineer maintainable

Caretaker of historic bld preserve hist. character of Summit

allow access for surrounding users - ease of access for cars. bikes, peds

Summit Hill Assoc - look at bridge cross section

#### Objective: Prioritize where the trail can land

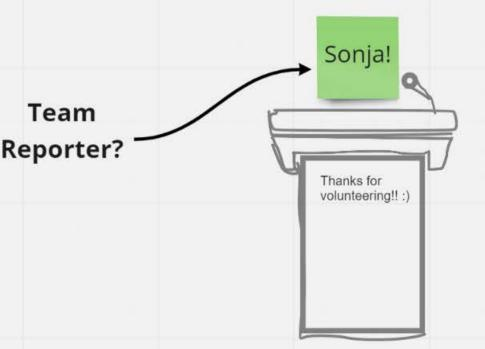
## DAC MEETING #1 FEBRUARY 15, 2022 BREAK OUT SESSION DISCUSSION

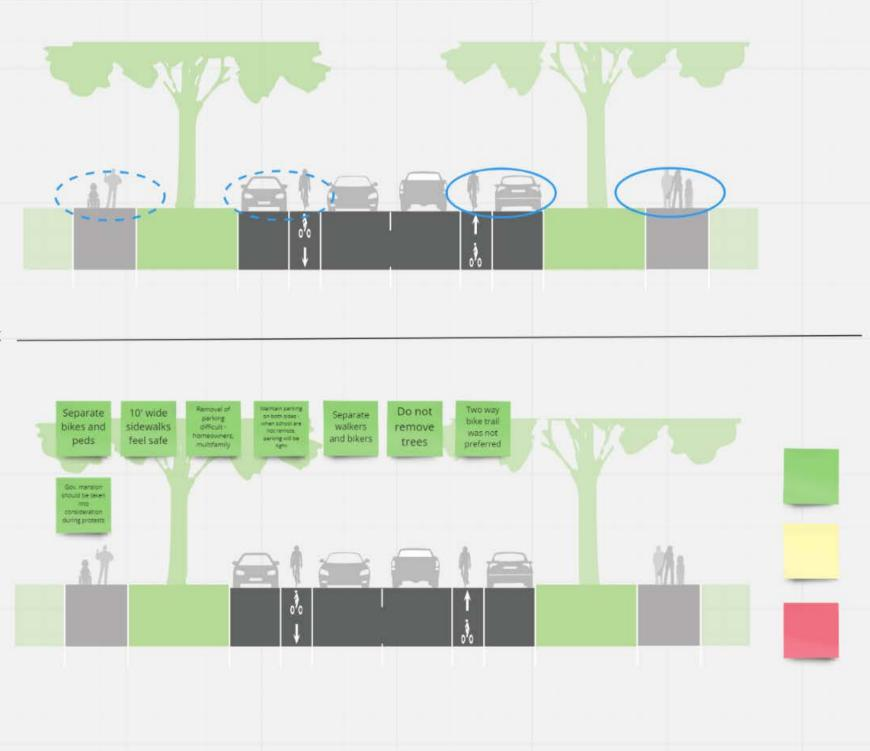
#### **Baseline**

- Bike & Ped Facilities for a Regional Trail = Above the curb
- Maintenance = Standard level of service
- Blvd Impacts = Limit within 8-10' of trees

#### **Critical Feedback**

- Multi-Use Scenario Vs. Separate Bike & Ped Realms
- IF Separated: (2) One-Way cycle track Vs. (1) Two-Way cycle track
- · Facility in the median or not
- · Parking Restrictions & removal





## **Precedents**

#### **DAC MEETING #1**















