Westgate Design Update

Park at Westgate - Berry Street & Myrtle Ave, Saint Paul MN

Saint Paul Parks and Recreation,
Division of Design and Construction

Liz Hixson, Liz.Hixson@ci.stpaul.mn.us



Meeting Expectations

Presentation will be brief to allow time for live questions

To help the meeting run smoothly, please:

- Keep yourself on mute until the question period
- If you have questions during the presentation, please type them into the meeting chat
- I will break every few minutes to check the chat, review questions, and answer briefly before moving along



Introduction: Meeting Agenda

- Introduction, Agenda, Goals
- Project Timeline
 - Construction summer 2021
- Park Context
- Area Plans Summary
- Historic Site Context
- Park Design
- Share your thoughts: feedback and questions



Introduction: Meeting Goals

• Goals:

- Review previous plans and concept designs
- Present a revised plan incorporating feedback received to date
- Gather feedback on the revised design, and priority elements
- Reserve time for live question and answer
- Explain next steps



Project Timeline

2008 - 2017

2008 – Westgate Station Area Plan

2010-2013 – Light Rail under construction

2013 - Strategic Stormwater Solutions for Transit Oriented Development

2014 – Greening the Green Line plan

2017 – Public Realm Plan creates new street and open space framework

2018

Developer agreement for Parkland Diversion, land and partial construction funding to City

• DECEMBER 2019: Initial community engagement, design concepts A & B shared

2019

• SUMMER 2019: Concept refined

Community update in June 2019

Project on hold Fall 2019, developer/ contractor not complete — Inform community to expect park in 2021

2020 to 2021

• SUMMER 2020:
Site available, seeded with native plants, land survey completed

WINTER 2020-2021:
 Develop construction documents; bidding

SPRING-FALL 2021:

Park construction

Future Opportunities

• FUNDING:

Seek additional resources

• ENGAGEMENT:

Update community and request feedback for next phase options

• DESIGN & CONSTRUCTION:

Build trail and if money allows, add to park

CURRENT FUNDING AVAILABLE

\$315,000 Construction (from Parkland Dedication funds)

Park Context










Park Context - Views

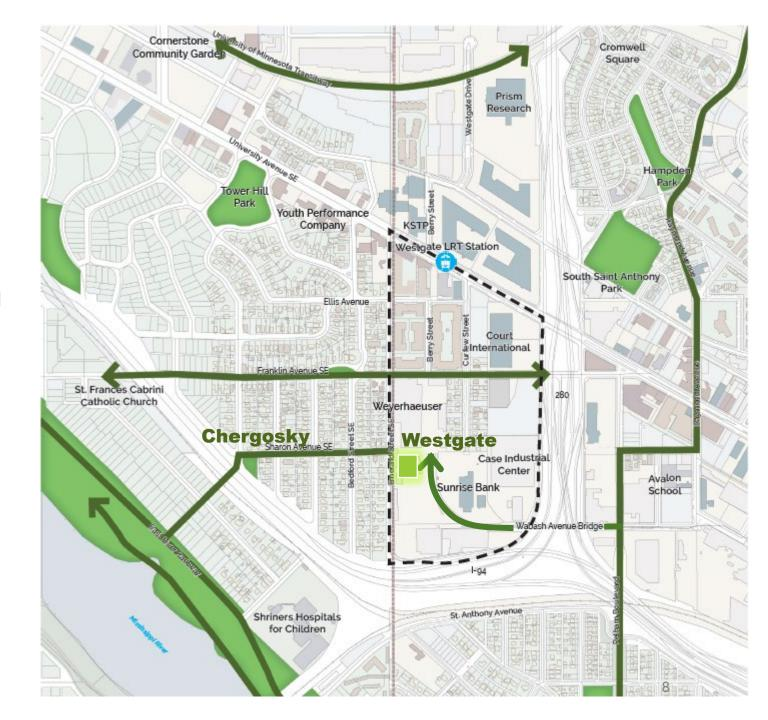




Area Plans

- 2008 Westgate Station Area Plan (<u>link to plan</u>)
 - Identified a lack of outdoor gathering spaces, open space noted as a priority improvement
- 2013 Strategic Stormwater Solutions for Transit Oriented Development (<u>link to plan</u>)
- 2014 Greening the Green Line study of park space along light rail train line (<u>link to plan</u>)
- 2017 Westgate Public Realm Plan (<u>link to plan</u>)

<u>Link to St. Paul PED's background info</u> about the Light Rail development



Area Plans: Public Realm Plan Concepts (2017)



Flexible Lawn Concept (UDA)



Rolling Hills Concept (UDA)

Park Concept Plans



Park Concept Plans

Feedback from SAPCC (November 2020)

- Activate north west corner
- Create internal pathways
- Native plants as a buffer at Emerald and Van Buren
- Create a place for respite seating with shade, reduce feeling of open flat site
- Emphasize softscape and native plantings
- Screen views of the cell tower
- Include art or poetry about nature
- Don't emphasize festival street, concept does not fit
- Playground toward middle of the park, not at edge
- Consider stormwater





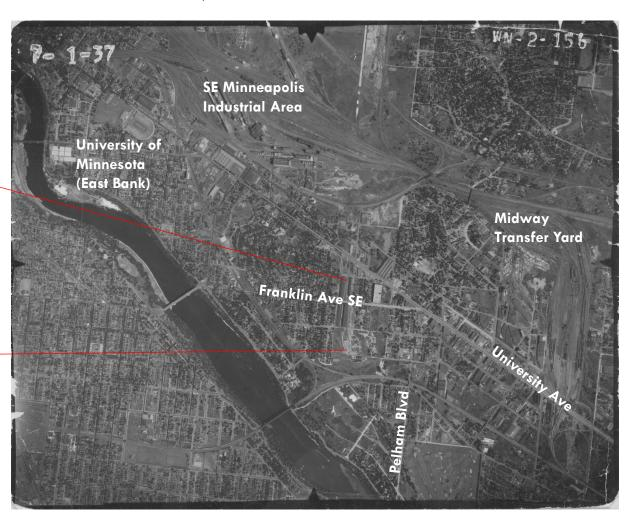
(2020)

2

Concept

Historic Site Context (Aerial from 1937)

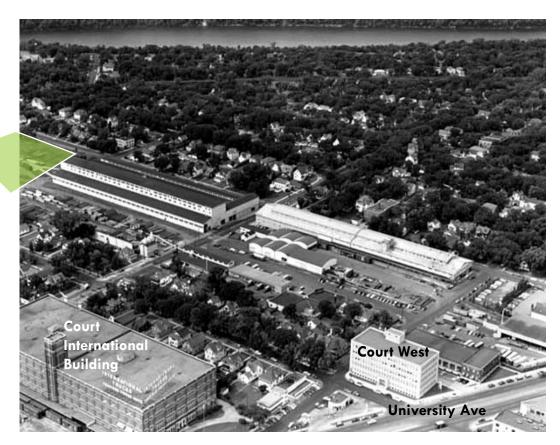




U of M Historic Air Photos (MNHAPO) http://geo.lib.umn.edu/Hennepin_County/y1937/WN-2-156.jpg




Weyerhauser Lumber Yards (ca. 1953)



Weyerhaeuser Twin City yards, 2563 Franklin Avenue, St. Paul – found online via MNHS archives, circa 1953. Url:

https://collections.mnhs.org/cms/media?kind=full&irn=10060552

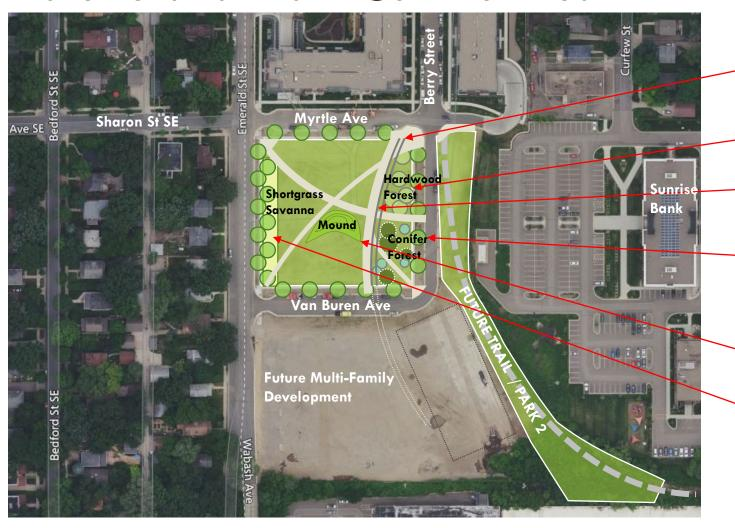


Westgate Park Design: Merging Rail Lines





Westgate Park Design: Palette and Plant Communities

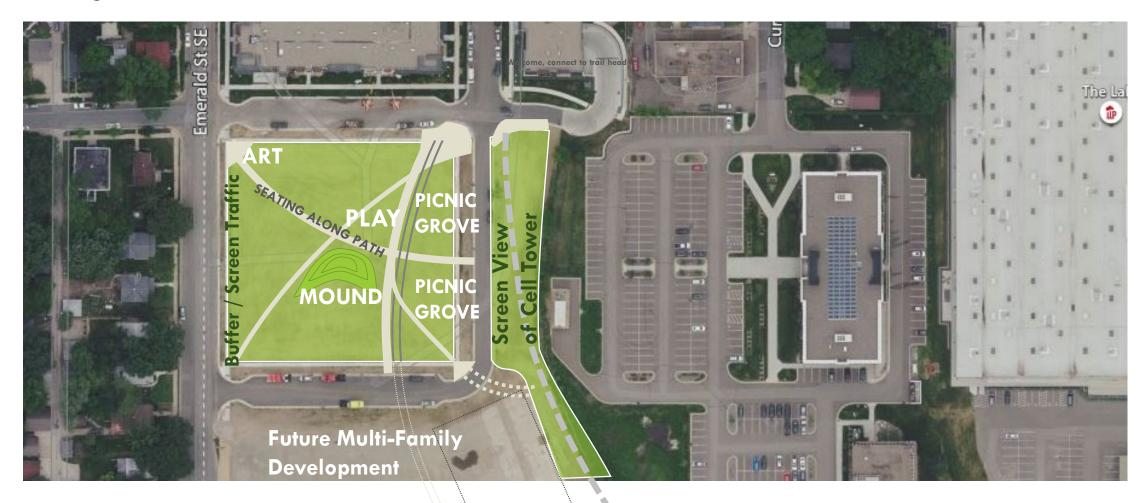








Westgate Park Design: Program





Westgate Park Design: Art/Sculpture



http://www.edelmansculpture.com/railroad-rails.html



https://www.shawmut.com/assets/images/back_end/portfolio/1_1424294801_HarvardPlaza-8.jpg

Westgate Park Design: **Furnishings**



Westgate Park Design: Playground



https://berliner-playequipment.com/us/product/the-globe/

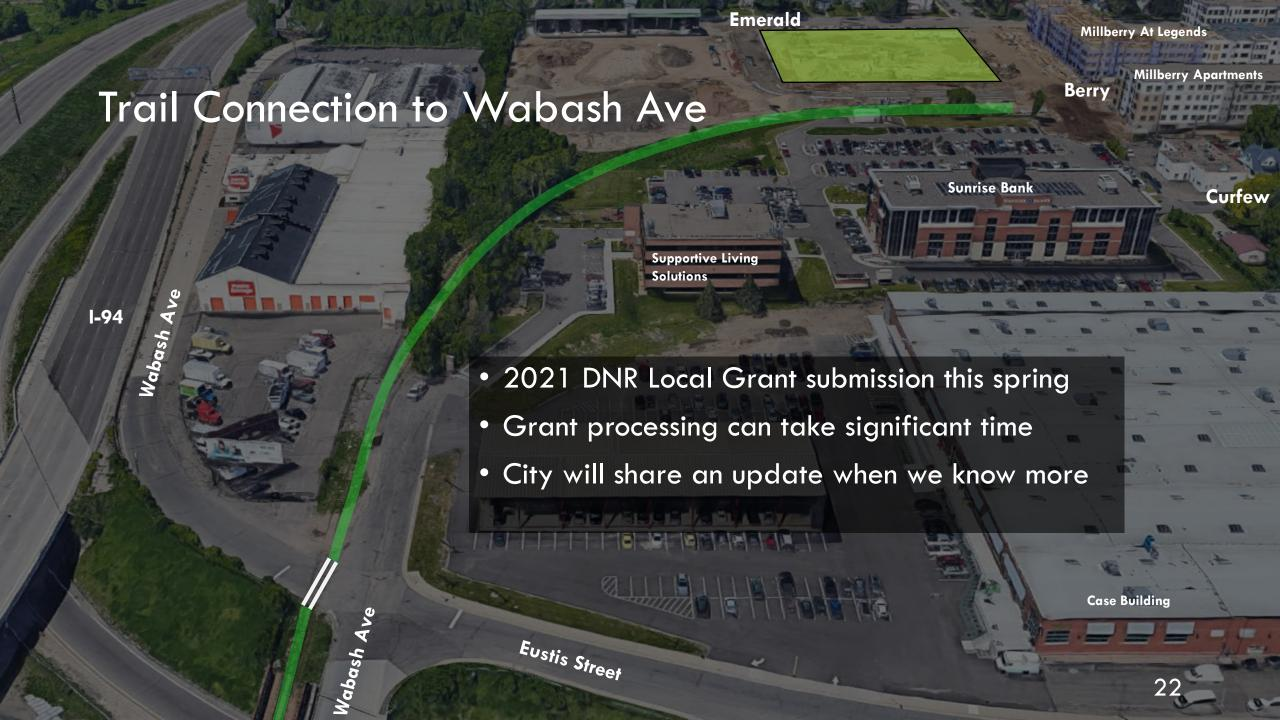








Railroad Park, Birmingham AL



Share Your Thoughts

- Vote on Park Name
 - VOTE HERE
 - Link will be pasted into meeting chat
- Please type questions into the meeting chat.
- Next, we will begin time for questions.
 Speak slowly and clearly, and if you are comfortable please turn on your camera while speaking
- Online survey open until Feb 16th
 - https://www.surveymonkey.com/r/Westgate20
 21

- Survey will ask for your input on:
 - Art options (e.g. Rail reuse, poetry, nature or lumber inspired)
 - Play components
 - Priorities which option should the City allocate +/- \$40,000 toward?
 - Shade structure/pavilion
 - More play equipment
 - Additional money for public art and artistic benches
 - Additional funds for the Wabash Ave trail
 - Vote on the Park Name
 - Boundary Land
 - Unity Park
 - Westgate Park
 - Western Edge Park
 - Write in (other)

Next Steps

- Online Survey open for two weeks
 - https://www.surveymonkey.com/ /r/Westgate2021
 - Link will also be pasted into meeting chat
- Refine design and update timeline based on feedback
- Community comments on plan February
- Develop construction documents
- Bid late spring/early summer



Questions and Thank You!

- Please speak slowly and clearly, and if you are comfortable please turn on your camera while speaking. Limit your question to two minutes.
- You can also type questions into the chat.
- We will place these meeting materials on the <u>City project</u> <u>webpage (web link)</u>

